North Atlantic Right Whale Consortium Annual Meeting



Halifax Convention Center Halifax, Nova Scotia, Canada 24-25 October 2023

www.narwc.org











North Atlantic Right Whale Consortium

Annual Meeting

24-25 October 2023 Halifax Convention Center

With Special Remote Attendee Programming on 23 October 2023

MEETING FORMAT AND AGENDA

Pre-Meeting:

Prior to the meeting, all registered participants will receive a unique meeting site login code that will allow them to view all pre-recorded presentations in advance of the meeting. All <u>underlined</u> presentations should be viewed **in advance of the meeting** as they <u>will not</u> be shared live. Those presentations that are not underlined will be shared **live** during the meeting. The six-digit number preceding the presentation title corresponds to the video number on the meeting site. Please note that presentations that are to be viewed live will be uploaded to the meeting site **post meeting**, and therefore have six-digit codes as well.

Participants (both onsite and remote) may submit questions/comments for presenters in advance of the meeting using the question submission link on the meeting page.

Electronic copies of the Poster Presentations will be available on the Meeting page in advance of the meeting.

Live Meeting:

Remote participants will be able to view the meeting, including live presentations and discussions, using the zoom access links on the meeting site.

Following any live presentations within a session, a discussion panel will take place with all presenters within that session. Presenters who are onsite will gather at the front of the auditorium and presenters who are remote will be pinned to the top of the zoom meeting and visible to onsite participants. The panel will take questions/comments from both onsite and remote meeting participants. Remote participants will be able to come off mute to ask their questions and/or can submit via the zoom chat.

All meeting materials (both static and live) are intended for registered participants only and may not be shared in any capacity. All participants have agreed to the meeting Code of Conduct. There is no external recording (including but not limited to video, audio, screenshots, or photography) or sharing (including social media) of any material (including but not limited to presentations, presentation content, discussions) without explicit consent of the presenter, speaker, moderator, etc. The meeting will be recorded to facilitate the synthesis of meeting notes to be distributed to participants only.

*A login is required to access the Meeting page via the NARWC website

*Time listed are ADT

23 October 2023

6:00PM Special Remote Attendee Evening Programming

Zoom link posted on meeting page

Community and Youth Engagement in Conservation

Moderators: Bill McWeeny, The Calvin project Jen Kennedy, Blue Ocean Society for Marine Conservation

Remote meeting attendees are invited to join the Calvineers and other community conservation organizers for this pre-meeting event.

Twenty years ago, a small group of 7th and 8th grade Adams School Students and their teacher, Bill McWeeny, formed The CALVIN Project for the purpose of educating people about the world's most endangered large whale, the North Atlantic right whale. Known as the Calvineers, these students continue their efforts today.

The Calvineers will share their short film about Calvin, a 31-year-old North Atlantic right whale, and along with other community conservation organizers, will provide their perspectives on advancing right whale and ocean conservation through community engagement.

24 October 2023

800-830AM Check in

- 830AM Opening / Keynote Scott Kraus, NARWC Chair
- **900AM** Session 1: Data Collection and Management Moderated by Scott Kraus
- 01.01.01 North Atlantic Right Whale Catalog update and whale naming results
 - Philip Hamilton, Anderson Cabot Center at the New England Aquarium
- 01.01.02 Report on the September 2023 workshop to review and evaluate current telemetry technologies for NARW conservation
 - Kim Damon-Randall, NOAA's National Marine Fisheries Service
- $01.01.03 \ \textbf{A} \ \textbf{Management-focused population viability analysis for North Atlantic right whales}$
 - Daniel Linden, NOAA/NMFS/NEFSC
- 01.01.04 <u>A new statistical method for estimating the population size of the North Atlantic right</u> <u>whale</u>
 - Steve Wang, Swarthmore College
- 01.01.05 <u>Fisheries and Oceans Canada: An update on research and monitoring activities for North</u> <u>Atlantic right whales (*Eubalaena glacialis*)</u>
- Angelia Vanderlaan, Fisheries and Oceans Canada, Bedford Institute of Oceanography 01.01.06 Near real time monitoring of North Atlantic right whale injuries 2023
 - Heather Pettis, Anderson Cabot Center for Ocean Life at the New England
 - Allison Henry, Northeast Fisheries Science Center

*A login is required to access the Meeting page via the NARWC website

*Time listed are ADT

1030AM Break

- **1100AM** Session 2: Health, Reproduction, and Mortality Moderated by Philip Hamilton
- 01.02.01 Estimating the effects of multiple stressors on the health, survival, and reproduction of North

Atlantic right whales

- Enrico Pirotta, University of St Andrews
- 01.02.02 North Atlantic Right Whale Mortality Events 2023
 - Bill McLellan, University of North Carolina, Wilmington
- 01.02.03 Effects of fishing gear entanglement on the health, survival, and reproductive dynamics of North Atlantic right whales
 - Nathan Crum, Fish and Wildlife Research Institute, Florida Fish and Wildlife Conservation Commission
- 01.02.04 <u>Update on the North Atlantic Right Whale Unusual Mortality Event: 2017-Present</u>
 Deborah Fauguier, National Marine Fisheries Service
- 01.02.05 Investigating the effects of inbreeding depression on reproductive success in North Atlantic right whales
 - Carla Crossman, Saint Mary's University
- 01.02.06 <u>What's in a biopsy: Maximizing the use of skin and blubber for North Atlantic right</u> whale health assessment research
 - Marisa Trego, NOAA Fisheries
- **1200PM** Session 3: Acoustics Moderated by Hansen Johnson
- 01.03.01 Identifying North Atlantic right whale upcalls using a model of human auditory perception: Comparison with the Low Frequency Detection and Classification System (LFDCS)

• Wilfried Beslin, Fisheries and Oceans Canada, Bedford Institute of Oceanography

- 01.03.02 Autumn acoustic behavior of right whales in Southern New England
 - Susan Parks, Syracuse University
- 01.03.03 Current NARW Passive Acoustic Monitoring Project updates from the NEFSC
 - Julianne Wilder, NOAA NEFSC
- 01.03.04 <u>Detection range estimates of glider-recorded baleen calls in proximity to Gulf of St.</u> <u>Lawrence shipping lanes</u>
 - Katherine Indeck, University of New Brunswick
- 01.03.05 Using synthetic NARW upcalls and deep artificial neural networks for acoustic detection
 - Fabio Frazao, Dalhousie University

100PM Lunch – Extended

Lunch provided onsite. The break is long by design to allow for breakout sessions and for participants to take advantage of being together to connect, engage in strategic planning, etc.

*A login is required to access the Meeting page via the NARWC website

*Time listed are ADT

145PM Breakout Session

• **Right Over the Edge: The Search for the North Pacific Right Whale – Main Meeting Hall** *Remote participants should remain in the main meeting zoom to participate.*

Stream the film online and join the discussion of how a film can inform conservation for North Pacific right whales. The stream link and password will be shared with registered participants on October 17, 2023.

With an estimated 30 right whales in the Northeast Pacific, there is no time to spare bringing the plight of these critically endangered whales to the attention of the world. The organization Save the North Pacific Right Whale hopes to leverage the film to forward our conservation strategy for these whales.

After folks have streamed the film online prior to the meeting, Kate and Kevin from Save the North Pacific Right Whale will lead a discussion about our conservation plan with a focus on learning lessons from efforts to protect North Atlantic right whales.

Discussion will focus on:

- Forming partnerships
- What can be accomplished by a small team
- Key points in NARW conservation that should be employed in the Pacific
- Our conservation and education strategy
- How to speed up the timeline for NPRW protection

245PM Session 4: Distribution Moderated by Mark Baumgartner

- 01.04.01 A comprehensive assessment of drivers of North Atlantic right whale habitat use in the Northeast United States: beyond *C. finmarchicus*
 - Taylor Evans, Stony Brook University SoMAS
- 01.04.02 Explaining the spatial and temporal distribution of right whales in the Gulf of St. Lawrence : A modelling approach

Arnaud Mosnier, Fisheries and Oceans Canada

- 01.04.03 <u>More than just a migration corridor: Important North Atlantic right whale surfaceactive behaviors observed in the western Mid-Atlantic</u>
 - Amy Engelhaupt, Amy Engelhaupt Consulting
- 01.04.04 <u>Incorporating prey information into North Atlantic right whale density surface models</u> <u>used in decision support</u>
 - Camille Ross, Bigelow Laboratory for Ocean Sciences/UMaine
- 01.04.05 Assessing North Atlantic right whale abundance: A novel data fusion
 - Rob Schick, Duke University

01.04.06 Where the whales go for spring break: recent North Atlantic right whale observations near the shelf break south of New England and potential oceanographic drivers behind these distributions

• Christopher Orphanides, NOAA Fisheries

*A login is required to access the Meeting page via the NARWC website

*Time listed are ADT

400PM Session 5: Feeding Ecology Moderated by Kimberley Davies

- 01.05.01 Dive behavior of North Atlantic right whales (*Eubalaena glacialis*) in New England Waters: Insights from inertial sensor suction cup tagging
 - *Heather Foley, Integrated Statistics/Northeast Fisheries Science Center*
- 01.05.02 Understanding the energetic importance of Cape Cod Bay to the North Atlantic right whales
 - Christine Hudak, Center for Coastal Studies
- 01.05.03 <u>The southern Gulf of St. Lawrence as foraging habitat for the North Atlantic right whale</u>
 Catherine Johnson, Fisheries and Oceans Canada
- 01.05.04 High variability in Bay of Fundy zooplankton 2006-2022
 - Heather Koopman, Grand Manan Whale & Seabird Research Station/University of North Carolina Wilmington
- 01.05.05 <u>Diel patterns in the vertical distribution of North Atlantic right whale prey in the</u> southwestern Gulf of St. Lawrence, Canada
 - Gina Lonati, University of New Brunswick Saint John
- 01.05.06 <u>Abundance and energy density of subsurface layers of Calanus spp. in the southern Gulf</u> of St. Lawrence in spring 2022
 - Kevin Sorochan, Fisheries and Oceans Canada

500PM Calvin's Life History – A Short Film

• Aurora Simmons, Acadia Simmons, Luke Cukierski, Annabelle Kniesel; The CALVIN Project

The Calvineers film about Calvin's Life History was produced to illustrate the remarkable amount of data scientists have amassed about the North Atlantic right whale. Narration uses the hundreds of facts specifically collected about Calvin over her 31-year life span so far. Calvin's life is dramatized by giving her a voice and imagined thoughts throughout the film. The film will be presented as a work in progress.

Following their presentation, the Calvineers will remain in the main meeting hall for questions and conversation with attendees.

530PMDay 1 Wrap530-700PMOnsite and Remote Poster Session (see list of posters below)
Onsite Reception
Light hors d'oeuvres, two drink tickets per attendee, cash bar800PMBetween Breaths – Neptune Theater
Please join us for a special performance of Between Breaths - a fascinating retelling
of the story of Dr. Jon Lien who pioneered techniques for rescuing whales trapped
in fishing entanglements. Tickets are required for this event. Discounts available to
NARWC and Ropeless participants through October 12th. Tickets go on sale to the
general public on October 13th. Order your tickets <u>HERE</u>.

*Time listed are ADT

^{*}A login is required to access the Meeting page via the NARWC website

25 October 2023

830AM Business Meeting

The business meeting is open to ALL attendees. Please join us!

0915AM Break

- **0945AM** Session 1: New Technologies/Data Collection Techniques Moderated by Timothy Frasier
- 02.01.01 A glider-mounted shadowgraph camera for measuring pelagic copepod abundance and distribution in North Atlantic right whale habitat
 - Natasha Hynes, University of New Brunswick Saint John
- 02.01.02 Increasing whale detection capacity in the Canadian Atlantic waters by utilizing thermal land- and vessel-based automatic detection and classification systems
 - Aymeric Houstin, Woods Hole Oceanographic Institution
- 02.01.03 Satellite detection of North Atlantic right whales in foraging habitats *Kimberley Davies, University of New Brunswick*

02.01.04 Development of an Integrated AIS-Based Alert System for North Atlantic Right Whales (NARW) and Vessel Collision Avoidance

- Moses Calouro, Maritime Information Systems, Inc.
- **1030AM** Session 2: Offshore Wind Interactions and Mitigation Moderated by Michael Moore
- 02.02.01 Upcalling behavior and patterns in North Atlantic right whales, implications for wind energy development
 - Genevieve Davis, Northeast Fisheries Science Center
- 02.02.02 Recommendations for real-time passive acoustic monitoring near offshore wind energy development activities to help mitigate risks to North Atlantic right whales
 - Mark Baumgartner, Woods Hole Oceanographic Institution
- 02.02.03 From wind to whales: Potential hydrodynamic impacts of offshore wind on Nantucket Shoals region ecosystems
 - Erin Meyer-Gutbrod, University of South Carolina
- 02.02.04 Exploring overlap between NARW and ocean features: An autonomous-based oceanographic and ecological baseline
 - Josh Kohut, Rutgers University
- 1200PM Lunch

Student/Early Career Roundtables

Remote session moderated by Genevieve Davis (see meeting site for zoom link)

Join professionals in the right whale community as they share their career journeys and experiences. Host bios are provided in the abstract booklet. Look for reserved tables for onsite hosts. Remote session will be moderated by Genevieve Davis. start with brief introductions followed by opportunities to join remote hosts in their own breakout rooms for discussion.

*A login is required to access the Meeting page via the NARWC website

*Time listed are ADT

100PM Ropeless Consortium Meeting Summary

- Mark Baumgartner, Woods Hole Oceanographic Institution
- Sean Brillant, Canadian Wildlife Federation
- Michael Moore, Woods Hole Oceanographic Institution

130PM Session 3: Anthropogenic Event Monitoring and Mitigation - Entanglement Moderated by Sean Brillant

02.03.01 North Atlantic Right Whale Attached Gear Entanglements and Response 2023

- Moira Brown, Canadian Whale Institute
- Bob Lynch, Center for Coastal Studies
- 02.03.02 Quantifying entanglement risk of North Atlantic right whales in Canadian lobster fisheries
 - Shiva Jian-Javdan, Canadian Wildlife Federation
- 02.03.03 Habitat use of North Atlantic right whales in traditional lobster fishing grounds: Insights from a five-year fishermen-led data collection program
 - Lyne Morissette, M Expertise Marine
- 02.03.04 <u>The effects of North Atlantic right whale fishery closures on entanglement risk to other</u> <u>large whales in the Gulf of St. Lawrence</u>
 - Alexandra Friedman, Canadian Wildlife Federation/Dalhousie University
- 02.03.05 Fisheries and Oceans Canada (DFO): An adaptive fisheries management approach
 Melissa Landry, Fisheries and Oceans Canada
- 02.03.06 <u>A decision support tool for assisting multi-interest stakeholders in assessing the</u> entanglement risk of large whales in commercial fishing gear
 - Laura Solinger, Integrated Statistics/Northeast Fisheries Science Center
- 230PM Break
- **300PM** Session 4: Anthropogenic Event Monitoring and Mitigation Vessel Strikes Moderated by Jessica Redfern
- 02.04.01 Assessment of Vessel Strike Mortality Risk for North Atlantic Right Whales (NARW) along the U.S. Coast
 - Hannah Blondin, University of Miami CIMAS/NOAA Southeast Fisheries Science Center
- 02.04.02 <u>The probability of a lethal vessel strike for large whales: An update of available data and</u> <u>models to improve risk assessment</u>
 - Lance Garrison, Southeast Fisheries Science Center
- 02.04.03 Modeling changes in vessel strike risk to North Atlantic right whales as a result of Canada's traffic management measures in the Gulf of St. Lawrence
 - Alexandra Mayette, Canadian Wildlife Federation
- 02.04.04 <u>Recommended lanes for North Atlantic right whale conservation: An assessment of design and mariner cooperation</u>
 - Lisa Neyman, Florida Fish and Wildlife Conservation Commission
- 02.04.05 NOAA Fisheries role in vessel strike mitigation moving forward
 - Caroline Good, National Marine Fisheries Service

02.04.06 Transport Canada (TC) update on North Atlantic right whale vessel management measures

- Maxine Bilodeau, Transport Canada
- *A login is required to access the Meeting page via the NARWC website

*Time listed are ADT

400PM	Open Forum
	Moderated by Scott Kraus

500PM Meeting Wrap and Close

*A login is required to access the Meeting page via the NARWC website

*Time listed are ADT

2023 NARWC POSTER SESSIONS

In person and remote poster sessions will happen concurrently on the evening of **24 October 2023**. Remote posters will be presented during a zoom session with link posted on meeting site.

REMOTE POSTER SESSION

Moderated by Robert Kenney

Feeding Ecology

- 01 Are New York Bight copepods abundant and energy-rich enough to be prey for North Atlantic right whales?
 - Joseph Warren, Stony Brook University

New Technologies/Data Collection Techniques

- 02 An active learning pipeline for identifying whales in satellite imagery at scale
 - Caleb Robinson, Microsoft AI for Good Research Lab

Distribution

- 12 Spring and fall right whale presence in the Gulf of St Lawrence inferred from markrecapture aerial surveys
 - Tim Cole, NOAA Fisheries Northeast Fisheries Science Center

Anthropogenic Event Monitoring and Mitigation - Vessel Strikes

- 03 Sailing sector Marine mammal impacts
 - Damian Foxall, 11th Hour Racing team
- 23 A vessel speed dashboard for North Atlantic right whale management areas
 - Jeff Adams, Office of Protected Resources, National Marine Fisheries Service
- 25 U.S. Army Corps of Engineers updates on conservation and protection measure implementation in the South Atlantic region
 - Kathryn Lebow, US Army Corps of Engineers Jacksonville District
- 29 Alternative ecotourism as an example of how whale watch companies can support right whale protection
 - Laura Howes, Boston Harbor City Cruises/University of Massachusetts Boston

ONSITE POSTER SESSION

Data Collection and Management

- 04 Aerial line-transect surveys efforts of North Atlantic right whales in eastern Canada from 2017 to 2022 data exploration
 - Angélique Ollier, Maurice Lamontange Institute, Department of Fisheries and Oceans Canada
- 05 Whale Insight: a tool in support of advancing science communication for the North Atlantic right whale in Canada
 - Katherine McKercher, Fisheries and Oceans Canada
- 06 An international collaboration to produce transboundary models of occurrence and absolute density of North Atlantic right whales
 - Robert Schick, Duke University

*A login is required to access the Meeting page via the NARWC website

*Time listed are ADT

Behavior

- 07 In the strike zone? Tag data provides a better understanding of dive and surface behavior of North Atlantic right whales in the western Mid-Atlantic
 - Dan Engelhaupt, HDR Inc.
- 08 Interannual and spatial heterogeneity of North Atlantic Right Whale diving behaviour presents challenges for estimating availability bias to aerial surveys, entanglement and collision risks in the Gulf of St. Lawrence
 - Adèle Labbé, Fisheries and Oceans Canada

Distribution

- 09 An analysis of North Atlantic right whale/human interactions in the southeast US calving grounds relative to the northern foraging grounds
 - Amadi Afua Sefah-Twerefour, University of South Carolina
- 10 Prediction of potential foraging areas for the North Atlantic right whale in its main summer habitat
 - Andeol Bourgouin, Université Laval
- 11 Near real time prediction of the North Atlantic Right Whales distribution in the Gulf of St. Lawrence
 - Fanny Thiéry, Université Laval
- 13 North Atlantic right whale sightings and group composition in the VA/NC Mid-Atlantic: 2018–2023
 - Jessica Aschettino, HDR Inc.
- 14 North Atlantic right whale distribution in Southern New England during the winter and spring of 2023
 - Katherine McKenna, Anderson Cabot Center for Ocean Life, New England Aquarium
- 15 Distribution patterns of North Atlantic right whale aggregations in the Shediac Valley
 - Andréa Mesquita, University of New Brunswick
- 16 Applying an individual movement model to quantify dynamic habitat use of North Atlantic right whales
 - Abigail Kreuser, University of South Carolina
- 17 Abundance estimates of North Atlantic right whales in eastern Canada from aerial linetransect surveys between 2017 and 2022
 - Anne P. St-Pierre, Department of Fisheries and Oceans Canada

Feeding Ecology

- 18 Preliminary results from the deployment of high-resolution inertial sensing tags and collocated prey field analysis of North Atlantic Right Whales in the Gulf of St Lawrence
 - Jay Kirkham, Dalhousie University

Genetics

- 19 Genome-wide patterns of mutation load indicate genetic purging through inbreeding in the endangered North Atlantic right whale
 - Richard Orton, Saint Mary's University

*Time listed are ADT

^{*}A login is required to access the Meeting page via the NARWC website

New Technologies/Data Collection Techniques

- 20 Scaling whale monitoring using deep learning: A human-in-the-loop solution for analyzing aerial datasets
 - Malcolm Kennedy, Whale Seeker
- 30 Canadian Space Agency: smartWhales initiative
 - Laurent Giugni, Canadian Space Agency

Anthropogenic Event Monitoring and Mitigation - Entanglement

- 21 The importance of fine-scale data on fishing methods to improve entanglement risk assessments
 - Alexandra Cole, Canadian Wildlife Federation
- 22 Measuring weak breaking strength gear modifications before and after use in Atlantic Canadian fixed-gear fisheries
 - Krystyna Urbancic, Canadian Wildlife Federation

Anthropogenic Event Monitoring and Mitigation - Vessel Strikes

- 24 Speeding towards extinction: Vessel strikes threaten North Atlantic right whales
 - Julia Singer, Oceana
- 26 A review of vessel strikes of right whales- when, where, what types of vessels, and impact to whales
 - Amy Knowlton, Anderson Cabot Center for Ocean Life at the New England Aquarium
- 27 Vessel strike forensics of right whales a review of methodology and new findings
 Paul Kamen, Surface Propulsion Analysis
- 28 Co-occurrence of North Atlantic right whales and vessel traffic in emerging and existing habitat
 - Emily O'Regan, Cummings School of Veterinary Medicine at Tufts University

^{*}A login is required to access the Meeting page via the NARWC website

^{*}Time listed are ADT

^{*}Underlined talks should be view in advance of the meeting and will not be shared live

A vessel speed dashboard for North Atlantic right whale management areas

Adams, J.¹, Good, C.¹, Patterson, E.¹

¹ Office of Protected Resources, National Marine Fisheries Service, Silver Spring, Maryland 20910, USA (<u>jeff.adams@noaa.gov</u>)

One of the primary threats to the conservation and recovery of endangered North Atlantic right whales is mortality and serious injury from vessel collisions. In October 2008, the National Marine Fisheries Service (NMFS) implemented mandatory speed restrictions in designated Seasonal Management Areas (SMAs) along the U.S. East Coast to help mitigate this threat in their U.S. habitats (50 CFR § 224.105). In January 2021, NMFS' Office of Protected Resources (OPR) released an assessment evaluating the efficacy of vessel strike risk reduction programs for North Atlantic right whales, including the mandatory speed restrictions established in 2008. A significant component of this assessment involved the analysis of vessel traffic within the SMAs, results of which were provided in an accompanying appendix. To facilitate the sharing of similar, but continuously updated, vessel traffic statistics in areas established to mitigate lethal vessel strikes involving North Atlantic right whales, NMFS' OPR has developed an online ArcGIS Dashboard that provides users with interactive, historical, and near real-time vessel traffic data aggregated by season, month, SMA, vessel type, and vessel speed class. Given the immense interest in this conservation issue and the prohibitive hardware requirements, limited access to data, and steep learning curve needed to perform sophisticated vessel traffic analyses, NMFS is striving to make this information more transparent and accessible to the public.

North Atlantic right whale sightings and group composition in the VA/NC Mid-Atlantic: 2018–2023

Aschettino, J.¹, Engelhaupt, D.¹, Engelhaupt, A.², Pusser, T.³, Cotter, M.¹, Richlen, M.¹, Bort Thornton, J.⁴, Bell, J.⁴, Jackson, K.⁵

 ¹ HDR Inc., Virginia Beach, Virginia, 23455, USA (<u>Jessica.aschettino@hdrinc.com</u>)
 ² Amy Engelhaupt Consulting, Virginia Beach, Virginia, 23455, USA
 ³ Todd Pusser, West End, North Carolina, 27376, USA
 ⁴ Naval Facilities Engineering Command, Atlantic Norfolk, Virginia, 23508, USA
 ⁵ Florida Fish and Wildlife Conservation Commission, St. Petersburg, Florida, 33701, USA

As part of the U.S. Navy's Marine Species Monitoring Program, HDR Inc. has been conducting aerial and vessel surveys for large whales off Virginia and North Carolina since 2015. Nonsystematic vessel surveys occurred seasonally (primarily October-March) on 184 days in nearshore and mid-shelf waters and year-round on 90 days in offshore waters. A total of 37 aerial surveys, encompassing portions of coastal, mid-shelf, and offshore waters, occurred year-round, though effort was not consistent across months or years. Between April 2018 and March 2023 North Atlantic right whales (NARWs) were sighted 19 times over 17 survey days. Sightings occurred in November (n=1), January (n=5), February (n=5), March (n=6), and April (n=2). Sightings were comprised of 46 unique NARWs. Of these, 25 (54.3%) are known males, 14 (30.4%) are known females, and sex is unknown for 7 individuals (15.2%). Ages, determined by photo-ID histories, ranged from newborn to minimum 42 years (mean=14). Group size ranged from 1–8 individuals (mean=3). Lone NARWs were observed on six occasions; four were yearlings, one was an adult female, and one was an adult of unknown sex. Paired NARWs were seen on five occasions: three unique cow/calf pairs, one adult male/female pair, and one pair with two adult females (one pregnant). The remaining eight sightings were comprised of 3-8 NARWs, four of which were in social active groups. Nine individuals were resighted two or more times, ranging from 1-1057 days between sightings. A concerted NARW focus during the winter of 2022/2023 resulted in a marked increase in the number of sightings and individual NARWs seen, with 27 unique NARWs documented (22 which occurred over a 14-day period). Data from these

efforts highlight the seasonal importance of Virginia and North Carolina for all demographic groups of NARWs and the importance of long-term monitoring efforts.

Recommendations for real-time passive acoustic monitoring near offshore wind energy development activities to help mitigate risks to North Atlantic right whales

Baumgartner, M.1

¹Woods Hole Oceanographic Institution, Woods Hole, Massachusetts, 02131, USA (mbaumgartner@whoi.edu)

Construction and operation of offshore wind farms has the potential to both help and harm the critically endangered North Atlantic right whale, and modifying or curtailing industrial activities when whales are present is one way the risks of noise exposure and vessel strikes are being managed. Realtime passive acoustic monitoring (PAM) will be an important component of this dynamic management, but how to best configure a PAM system for this purpose is not well understood. Monte Carlo simulations using an empirically derived acoustic detection function were conducted to evaluate the performance of various PAM sensors, configurations, and methods of triggering whale presence alerts for two industrial cases: (1) a wind turbine construction site with a 5-km radius risk zone, and (2) a 25-km by 4-km transit corridor between the coast and a wind farm. Despite achieving very low probabilities of missed alerts in risk zones for calling whales with the best PAM configurations (< 0.01), additional simulations of swimming and calling right whales suggested that there is a roughly 1 in 2 chance that a right whale will go undetected in the risk zones of construction sites and transit corridors because it will remain silent while there. These results suggest that (1) mitigation action should be triggered by the acoustic detection of whales within a buffer zone placed around a risk zone, because (a) the chances of a whale remaining silent over a larger area that takes them longer to traverse is lower (i.e., whales are more acoustically available for detection over a larger area) and (b) the chances of whales outside the risk zone subsequently entering the risk zone are reasonably high, and (2) more monitoring modalities (e.g., visual, infrared, satellite) must be employed to detect whales when they are not calling and therefore unavailable for detection by PAM.

Identifying North Atlantic right whale upcalls using a model of human auditory perception: comparison with the Low Frequency Detection and Classification System (LFDCS)

Beslin, W. A. M.¹, Theriault, J. A.², Flogeras, D.², Vanderlaan, A. S. M.¹

 ¹ Fisheries and Oceans Canada, Bedford Institute of Oceanography, 1 Challenger Drive, Dartmouth, Nova Scotia, Canada (wilfried.beslin@dfo-mpo.gc.ca)
 ² Ocean Environmental Consulting, 9 Ravine Park Cres., Halifax, Nova Scotia, Canada

Passive acoustic monitoring (PAM) makes it possible to assess North Atlantic right whale (NARW: Eubalaena glacialis) presence continuously over long time periods, but the vast volumes of data generated usually necessitate some level of automatic call recognition. Such automatic systems are almost always based on spectrograms calculated using the short-time Fourier transform (STFT). However, STFT-based detectors are usually less accurate than human analysts. Deep learning implementations can achieve impressive results in specific cases, but are dependent on large, often impractical numbers of example calls. This study investigates an alternative approach to NARW call recognition that models the human auditory system rather than calculating STFTs, an idea inspired by the fact that human analysts often hear differences between signals that otherwise look similar on a spectrogram. A simple auditory model was developed that produces 51 features associated with *timbre*, or the characteristic that enables humans to distinguish differences between sounds of equal loudness and pitch. To assess the effectiveness of these aural features for identifying NARW calls, generic tonal signals were autodetected from a fully annotated 7-day recording containing NARW upcalls. These signals were classified as being NARW upcalls or not using two classifiers: a quadratic discriminant function analysis (QDFA) classifier based on aural features, and the Low Frequency Detection and Classification System (LFDCS), a STFT-based system that also uses QDFA. Accuracy was assessed by calculating precision (the proportion of predicted upcalls that were actually upcalls), and recall (the proportion of existing upcalls that were successfully identified). Preliminary results showed a precision of 0.21 for the LFDCS compared to 0.40 for the aural classifier. Recall was 0.28 for the LFDCS compared to 0.67 for the aural classifier. Despite low scores overall, these results suggest that aural features are a viable

approach to NARW call recognition that can potentially outperform current methods.

Transport Canada (TC) update on North Atlantic right whale vessel management measures

Bilodeau, M.1

¹ Transport Canada, 330 Sparks Street, Ottawa, Ontario, K1A 0N8, Canada (Maxine.Bilodeau@tc.gc.ca)

The Government of Canada's vessel management measures for the 2023 season to reduce the risk of vessel collisions with North Atlantic right whales (NARW) in Canadian waters came into effect on April 19, 2023. The 2023 measures build off the measures from the previous years, and were developed in consultation with industry and scientists, taking into consideration past confirmed NARW detections, the latest science advice, navigational safety, and economic impacts. In addition to the large mandatory slowdown area covering much of the Gulf, measures first introduced in 2020, including a restricted area in and near the Shediac Valley and a voluntary slowdown in Cabot Strait, were once again implemented in 2023, with adjustments based on lessons learned in 2022. Surveillance technologies incorporated into the dynamic management of vessel measures in 2023, consist of aircraft from the National Aerial Surveillance Program (NASP) and underwater acoustic gliders.

Assessment of vessel strike mortality risk for North Atlantic right whales (NARW) along the U.S. coast

Blondin, H.^{1,2}, Garrison, L.², Adams, J.³, Patterson, E.³, Good, C.³, Gahm, M.³, Lisi, N.³

 ¹ University of Miami Cooperative Institute for Marine & Atmospheric Studies (CIMAS), Miami, Florida, 33149, USA (hannah.blondin@noaa.gov)
 ² Marine Mammal and Turtle Division, Southeast Fisheries Science Center, National Marine Fisheries Service, Miami, Florida, 331493, USA
 ³ Marine Mammal and Sea Turtle Division, Office of Protected Resources, National Marine Fisheries Service, Silver Spring, Maryland, 20910, USA

Vessel strikes are one of the main causes of North Atlantic Right Whales (NARW) mortalities. Estimating annual mortality rates due to vessel strikes

is important for informing potential management strategies. This study updates existing encounter-risk models by integrating regional information on U.S. vessel traffic, whale distribution, and whale behavior to quantify the spatial and temporal variability in the risk of vessel strike mortalities. Specifically, we build on Garrison et al. 2022 by updating the encounter risk model to include 1) parameters for different vessel size classes, 2) an updated probability of whale lethality given a strike, 3) an updated NARW spatial density model which reflects more recent northward shifts in foraging habitat, 4) collated NARW depth distributions across the U.S. species range, 5) a new whale probability of avoidance parameter. 6) two additional years of vessel tracking data, and 7) a correction factor for vessel size classes that are currently underrepresented in AIS data. We also simulated the effect of reductions in vessel speed on mortality risk. In winter months, when NARW are distributed throughout U.S. waters, we identified high risk areas in Cape Cod Bay, south of Martha's Vineyard and Nantucket, along the Mid-Atlantic coast, and throughout the Southeast, particularly from larger-sized vessels. Additionally, medium-sized vessels present a similar risk level to the larger classes in nearshore waters all along the coast, particularly, in the southeast U.S. In summer and early fall, we find risk is generally lower across the U.S. coast. Outputs from the model also indicate that the largest size class of vessels poses the most significant risk to NARW, however, slowing vessel speeds reduces mortality risk regardless of vessel size class.

Scaling whale monitoring using deep learning: a human-in-the-loop solution for analyzing aerial datasets

Boulent, J.¹, Charry, B.¹, McHugh Kennedy, M.¹, Tissier, E.¹, Fan, R.¹, Marcoux, M.², Watt, C. A.², Gagné-Turcotte, A.¹

¹Whale Seeker, Montreal, Quebec, Canada (malcolm@whaleseeker.com) ²Aquatic Research Division, Fisheries and Oceans Canada, Winnipeg, Manitoba, Canada

To ensure effective cetacean management and conservation policies, it is necessary to collect and rigorously analyze data about these populations. Remote sensing allows the acquisition of images over large observation areas, but due to the lack of reliable automatic analysis techniques, biologists usually analyze all images by hand. In this paper, we propose a human-in-the-loop approach to couple the power of

deep learning-based automation with the expertise of biologists to develop a reliable artificial intelligence assisted annotation tool for cetacean monitoring. We tested this approach to analyze a dataset of 5334 aerial images acquired in 2017 by Fisheries and Oceans Canada to monitor belugas (Delphinapterus leucas) from the threatened Cumberland Sound population in Clearwater Fjord, Canada, First, we used a test subset of photographs to compare predictions obtained by the fine-tuned model to manual annotations made by three observers, expert marine mammal biologists. With only 100 annotated images for training, the model obtained between 90% and 91.4% mutual agreement with the three observers, exceeding the minimum inter-observer agreement of 88.6% obtained between the experts themselves. Second, this model was applied to the full dataset. This experiment shows that the proposed human-in-the-loop approach is suitable for processing novel aerial datasets for beluga counting and can be used to scale cetacean monitoring. It also highlights that human observers, even experienced ones, have varied detection bias, underlining the need to discuss standardization of annotation protocols.

More recently, we have applied our pipeline to detect multiple cetacean species in the Gulf of St Lawrence, including North Atlantic Right Whales. We discuss the challenges and opportunities of applying machine learning methodologies developed for one set of target species to another.

Prediction of potential foraging areas for the North Atlantic right whale in its main summer habitat

Bourgouin, A.¹, Maps, F.¹, Records, N.², Bellanger, S.³, Jaegler, T.³, Mohammadpour, A.³

 ¹ UMI Takuvik, CNRS – Université Laval, Québec, QC, G1V 0A6, Canada (andeol.b@hotmail.fr)
 ² Bigelow Laboratory for Ocean Sciences, East Boothbay, Maine, 04544, USA
 ³ ARCTUS Inc, Rimouski, Quebec, G5L 9H9, Canada

North Atlantic right whales are currently classified as a critically endangered species. In recent decades, ship strikes and fishing gear entanglements have been the identified causes of most deaths. Meanwhile, the main prey population of historical right whale habitats, mostly large *Calanus* species, is decreasing. In correlation, right whales have been observed further north of their usual summer feeding areas, in the Canadian waters, where they are especially vulnerable to vessel activities. To allow the Canadian government to minimise this impact, it is essential to identify the areas where right whales are most likely to be encountered, at sufficiently detailed spatial and temporal scales. To support these efforts, the SIMBA project aims to use models and satellite derived information to predict right whales' movements on the Northwest Atlantic shelf.

As the location of right whales in their summer habitat is closely linked to that of their prey, the objective of this PhD thesis is to build models that predict potential aggregation areas of right whale prey in their main summer habitat. *Calanus* species, like many other zooplankton taxa, are transported by currents but can voluntarily change depth by vertical migration. The different depths chosen lead them to take different vertically stratified currents, resulting in significantly different distributions over time. I will integrate the choice of depths of copepods as a function of environmental parameters within hydrodynamic models to simulate their movements and determine their potential aggregation areas.

The results of these analyses will be integrated within another PhD project that aims to create right whale distribution prediction models. Additionally, when compared with right whale sightings and satellite data on primary production and oceanic fronts distribution, they will provide a basis for a better understanding of the foraging strategies of right whales.

North Atlantic Right Whale Attached Gear Entanglements and Mitigation 2023

Brown, M.¹, Lynch, B.²

 ¹ Canadian Whale Institute/Campobello Whale Rescue Team, 16 Herring Cove Road, Welshpool, NB E5E 1B6 (moirabrown@rightwhales.ca)
 ² Center for Coastal Studies/Marine Animal Entanglement Response, 5 Holway Avenue Provincetown, MA 02657

The right whale entanglement records for the year are presented at the annual NARW consortium meeting. Since January 2023, there have been 21 sightings of seven entangled right whales: $\#5120 (2 \text{ yo } \bigcirc), \#4904 (4 \text{ yo } \bigcirc), \#4545 (8 \text{ yo } \bigcirc), \#4501 (8 \text{ yo } \bigcirc), \#4042 (13 \text{ yo } \bigcirc), \#3812$ (Nimbus 15 yo $\bigcirc), \#1218$ (Argo 42+ yo $\bigcirc)$). These sightings ranged from the Gulf of St. Lawrence to Georgia. Six cases were newly discovered for the time period including one individual that became entangled twice (#4545). This

is above the average of 5.2 new cases per year over the last decade. One case (#5120) was a re-sighting of an ongoing case reported at prior consortium meetings while another ongoing case from 2022, #4501, was confirmed to have shed his entanglement. Of the new cases, four whales (#4904, #1218, #4545, #5120) were likely carrying a lethal entanglement, while two other whales (#3812 and #4042) were potentially life threatening. At least 10 aerial searches, and eight on-water operations were mounted to tag, or attempt disentanglement, during which two whales were successfully disentangled (#3812 and #1218). One whale, #4042, was confirmed to have shed its entanglement without intervention. Atlantic Large Whale Disentanglement Network members are urged to keep watch for the individuals still entangled and report any sightings immediately.

Development of an Integrated AIS-Based Alert System for North Atlantic Right Whales (NARW) and Vessel Collision Avoidance

Calouro, M.1

¹ Maritime Information Systems, Inc., Orleans, MA 02653 (mjc@mgn.com)

The North Atlantic Right Whale (NARW) are critically endangered and increasingly vulnerable to vessel strikes. Our project revolves around an existing network of AIS receive-only sites along the US East Coast. Software and network radio hardware will be upgraded with send-receive capability. The system will transmit virtual buoys, safety related text messages and geographic area specific Automatic Identification System (AIS) messages. The current NOAA rule is aligned with AIS carriage requirements. Our aim is to automatically, rapidly and effectively inform mariners of their presence in seasonal management areas and, if available in near real time, presence of NARWs in their proximity. Our project integrates cutting-edge technology with AIS tranceivers delivering information directly to the mariner's primary navigation display. With permission, the core NARW dataset would be derived from curated sources

(WhaleMap/WhaleAlert,etc), encompassing aerial surveys, acoustic monitoring, vessel sightings, and satellite tracking. In certain cases, select NARWs may be equipped with temporary satellite tracking devices, enabling near real-time location updates. By amalgamating this multi-source tracking data into our AIS network, we facilitate the generation of automated real-time alerts. When a NARW is detected within a predefined proximity to a vessel,

our system can instantaneously dispatch targeted alerts via AIS to mariners within the vicinity. These alerts, concise and limited to 156 characters, offer safety recommendations, such as reducing vessel speed and maintaining a safe distance. Notably, the system has the capacity to overlay virtual buoys onto mariners' Electronic Chart Systems (ECS)/Electronic Chart Display and Information Systems (ECDIS) to designate on-demand gear locations. Depending on the project requirements, up to 64 buoys can be projected from each AIS tranceiver. The system also has the ability to transmit SMAs and DMAs. This information is depicted in a variety of ways, depending on the ECS/ECDIS display. The robustness of our project lies in the seamless integration of whale tracking data with AIS technology, guaranteeing the accuracy and promptness of automated alert delivery. The use of AIS, a standard maritime communication component, often intertwined with ECS/ECDIS, ensures mariners receive immediate, actionable information that heightens their situational awareness and safety. In summary, our project signifies a substantial leap forward in maritime safety and NARW conservation, harnessing AIS technology in novel ways. By leveraging established infrastructure, real-time data streams, active scientific and mariner engagement, we aspire to curtail the risks of vessel strikes and entanglements, contributing to the preservation of the NARW population. This AIS-centric approach serves as a template for addressing analogous conservation challenges in marine ecosystems while emphasizing the importance of real-time alerts and mariner collaboration.

The importance of fine-scale data on fishing methods to improve entanglement risk assessments

Cole, A.K.¹, Vézina, E.J.¹, Jian-Javdan, S.¹, Mayette, A.¹, Brillant, S.W.^{1,2}

 ¹ Canadian Wildlife Federation, Halifax, Nova Scotia, B3H 4R2, Canada (alexandrac@cwf-fcf.org)
 ² Department of Oceanography, Dalhousie University, Halifax, Nova Scotia, B3H 4R2, Canada

Efforts to eliminate threats to North Atlantic right whales must be informed by sound and defensible quantitative data. Detailed information of gear configurations and fishing methods used in fixedgear fisheries can improve entanglement prevention and alleviation initiatives. Such details include line specifications (e.g., diameter, material), set configurations (e.g., types of attachments, scope of

line), or specific local practices (e.g., depth fished, soak times). In Canada, some of this information is publicly available via DFO's fishery-specific Integrated Fisheries Management Plans but little detail is known outside those who work in the industry, especially when pertaining to regional differences. Lack of this knowledge creates limitations for scientific investigations and effective management actions. Surveying fish harvesters is an effective way to record this knowledge. Previous surveys have been conducted in some fixed-gear fisheries (Bay of Fundy and Scotian Shelf regions, and Area 12 snow crab), however, details remain undocumented for fisheries outside these efforts. To begin to address these gaps, a survey was developed and distributed in Gulf of St. Lawrence lobster fishing areas (LFAs 20-26). Responses can be used to improve predictions of line densities and distribution in quantitative entanglement risk assessments to better identify priority areas for management and to assess the effectiveness of different management measures to protect whales. Characterizing fishing methods can also be used to further support regional suitability assessments of entanglement prevention (e.g., on-demand gear) or alleviation (e.g., low breaking strength rope). Ultimately, this improved knowledge broadens opportunities for harvesters to contribute to the improvement of management decisions while supporting evidence-based and regional-specific management measures for fisheries and whales.

Spring and fall right whale presence in the Gulf of St Lawrence inferred from markrecapture aerial surveys

Cole, T.¹, Ogilvie, A.², Thompson, E.³, Dufour, M.³, Cholewiak, D.¹, Ratelle, S.³, S.M. Vanderlaan, A. S. M.⁴

 ¹ NOAA Fisheries Northeast Fisheries Science Center, 166 Water Street, Woods Hole, Massachusetts, 02543, USA (tim.cole@NOAA.GOV)
 ² Integrated Statistics, 16 Sumner St., Woods Hole, Massachusetts 02543, USA
 ³ Fisheries and Oceans Canada, Gulf Fisheries Centre, 343 Université Avenue, Moncton, New Brunswick, Canada
 ⁴ Fisheries and Oceans Canada, Bedford Institute of Oceanography, 1 Challenger Drive, Dartmouth, Nova Scotia, Canada

Mark recapture aerial surveys targeting North Atlantic right whales provide valuable information on distribution, abundance, health, and migration

patterns. The goals of this study included estimating the number of individual right whales present in the Gulf of St Lawrence (GSL) during spring and fall sampling periods, establishing the potential extent of individuals' seasonal residency, and developing timelines of individuals' movement between the GSL and US waters. We used directed aerial surveys to locate and photograph right whales for individual identification, and generated discovery curves for each sampling period. We photographically captured 25 individuals during our surveys in November 2021 and 26 in November 2022, and 26 individuals in May 2022 and 102 in June 2023. Discovery curves did not reach an asymptote in any of our sampling periods, signaling active immigration into the GSL and/or the presence of more individuals not yet identified. Of the 44 unique individuals identified during our May and November surveys in 2022, eight were photographed in both periods, suggesting potential residencies of seven months. Our photographic captures of individuals in US habitats before and after their captures in the GSL were used to further assess the timing of the whales' movements into and out of Canadian waters. We had few recaptures in both the GSL and US waters in 2021 and 2022, but during our June 2023 sampling period we recaptured 56 whales in the GSL that we had seen earlier in the year in US waters. The smallest interval between successive transboundary captures was 19 days, and averaged 77 days (SD = 26.3 days). These results provide a coarse description of right whale presence in the GSL and potential time frames of transboundary movement that could be further refined by incorporating photographic captures from other teams and additional years of sampling.

Investigating the effects of inbreeding depression on reproductive success in North Atlantic right whales

Crossman, C.A.¹, Hamilton, P.K.², Brown, M.W.³, Frasier, T.R.¹

 ¹ Saint Mary's University, Halifax, Nova Scotia, B3H 3C3, Canada (carla.crossman@smu.ca)
 ² Anderson Cabot Center for Ocean Life, New England Aquarium, Boston, Massachusetts, USA
 ³ Canadian Whale Institute, Welshpool, New Brunswick, E5E 1B6, Canada

Small populations leave limited opportunities for mating, and as such, individuals become more and more related as population size decreases. Mating with close relatives can lead to a reduction in fitness known as inbreeding depression. In North Atlantic

right whales, small population size, low levels of genetic diversity, and higher levels of inbreeding compared to southern right whale raise concerns about the potential impacts of inbreeding on species recovery. In addition to a suite of anthropogenic stressors, North Atlantic right whale persistence is threatened by poor reproductive performance. Females are not producing calves as often as we expect, and there is considerable variance in reproductive output where some females successfully calve fairly frequently, while many females of reproductive age have never produced a viable calf. We used reduced representation sequencing to sequence approximately 2% of the genome of 100 North Atlantic right whale females with known reproductive histories to investigate whether inbreeding depression can help explain the variance in reproductive success. We compared measures of inbreeding to estimates of fecundity for females as calculated with a de-lifing method. Mean individual fecundity was positively associated with inbreeding history, meaning individuals that have higher levels of realized inbreeding were not as successful at producing calves as their counterparts. We also model the relationship between individual inbreeding and fecundity to better quantify how reproductive performance is being driven by inbreeding coefficients. As the population remains small, we will continue to lose genetic diversity through genetic drift, increasing the inbreeding coefficients of individuals, which could in turn lead to further reductions in fecundity.

Fortunately, the reduced fecundity is not exclusively explained by inbreeding, and therefore, other mitigation efforts to minimize threats and stressors to North Atlantic right whales may also to have positive impacts on their reproductive success.

Effects of fishing gear entanglement on the health, survival, and reproductive dynamics of North Atlantic right whales

Crum, N. J.¹, Gowan, T. A.¹, Hostetler, J. A.^{1,2}, Schick, R. S.³, Knowlton, A. R.⁴, Pettis, H. M.⁴, Hamilton, P. K.⁴, Rolland, R. M.⁴

 ¹ Fish and Wildlife Research Institute, Florida Fish and Wildlife Conservation Commission, St. Petersburg, Florida, USA (nathan.crum@myfwc.com)
 ² Eastern Ecological Science Center, U.S. Geological Survey, Laurel, Maryland, USA
 ³ Nicholas School of the Environment, Duke University, Durham, North Carolina, USA ⁴ Anderson Cabot Center for Ocean Life, New England Aquarium, Central Wharf, Boston, Massachusetts, USA

Fishing gear entanglements can compromise health and lower survival and reproductive output of wildlife, which can slow population growth or cause population declines. However, entanglements may go unobserved, making it difficult to quantify their effects on individuals' vital rates and a population's trajectory. Fishing gear entanglements are a leading cause of death for North Atlantic right whales; however, key sources of observation error have not been addressed when quantifying the effects of entanglement on the right whale population. We formulated a hidden Markov model that integrated 24 years of photo identification records, visual health assessments, entanglement assessments, and hormone assays to estimate body condition dynamics, and entanglement, survival, and reproductive rates of female North Atlantic right whales. The model also accounted for observation errors, including entanglements and reproductive events that were unobserved. Additionally, we used the model to conduct a counterfactual analysis to estimate the number of female right whales that would have still been alive and the number of calves that would have been born by the end of the study had no entanglements occurred during the study. We will present a summary of the model's structure and results with a focus on how fishing gear entanglements have impacted individual females' survival and reproductive rates as well as their cumulative impacts on the right whale population.

Report on the September 2023 workshop to review and evaluate current telemetry technologies for NARW conservation

Damon-Randall, K.¹, Gulland, F.M.D.², Thomas, P.O.², Weise, M.³, Labbe, A.⁴

 ¹National Oceanographic Atmospheric Administration, National Marine Fisheries Service, Silver Spring, Maryland, 20910, USA (kimberly.damon-randall@noaa.gov)
 ²Marine Mammal Commission, Bethesda, Maryland, 20814, USA
 ³Office of Naval Research, Arlington, Virginia, 20003, USA
 ⁴Fisheries and Oceans Canada, National Headquarters, Ottawa, Ontario, Canada

The North Atlantic right whale (NARW), one of the most endangered large whales in the world, is

exposed to a high volume of vessel traffic and commercial and recreational fisheries throughout much of its range. Entanglement in fishing gear and vessel strikes are the leading causes of NARW mortality, and efforts to manage these threats have been hindered, amongst other reasons, by limited scientific information on current NARW distribution, habitat use and movements. Biologging has revolutionized our understanding of animal movement, behavior, distribution, and habitat use. The use of "Type C" or consolidated satellite linked telemetry tags (Andrews et al., 2019) has done this for multiple cetacean species; however, early models have had deleterious health effects on some tagged individuals. Novel models of consolidated tags have been developed over the last decade, with field studies undertaken to evaluate performance and effects on individual humpback and Southern right whales. Here, we present the report from a workshop hosted by NOAA Fisheries, MMC, ONR, and supported by DFO, in September 2023, to review current telemetry technologies and the impacts of tags on individual whales, with an emphasis on recent Type C tag attachment improvements. The workshop included a review of the permitting requirements in the United States and Canada and a discussion of the critical management questions that might be addressed using data from biologging.

Satellite detection of North Atlantic right whales in foraging habitats

Davies, K.¹, Webster, A.², Babu, V.³, Brillant, S.⁴, Carlyle, C.G.¹, Lonati, G.¹, Johnston, D.⁵, Sharma, H.³, Tsui, O.W.²

 ¹ Department of Biological Sciences, University of New Brunswick, Saint John, New Brunswick, E2K
 5E2, Canada (kim.davies@unb.ca)
 ² Hatfield Consultants, Vancouver, British Columbia, V7P 0A3, Canada
 ³ AltaML Inc., Calgary, Alberta, T2P 0H3, Canada
 ⁴ Canadian Wildlife Federation, Halifax, Nova

Scotia, B3S 1A9, Canada

⁵Nicolas School of the Environment, Duke University, Beaufort, North Carolina, 28516, USA

Detection of large whales using satellite Earth observation technology is an emerging field, but numerous challenges exist and field case studies are still rare. The Government of Canada invested in the smartWhales program to fund consortia that examine the feasibility of using these data types and machine learning methods to detect North Atlantic right whales. This presentation discusses preliminary

results of a 3-year project aimed at processing satellite imagery collected over right whale feeding habitats in the Gulf of St. Lawrence and Cape Cod Bay to identify right whales. We present a performance analysis on a human-in-the-loop machine learning method for right whale detection in very high-resolution (<50 cm) satellite imagery. We present general detection performance metrics of our approach and discuss challenges in two contrasting scenarios: a relatively difficult detection scenario, where rare animals spend much of their time subsurface foraging in an offshore habitat with variable weather conditions (Gulf of St. Lawrence), and a simpler detection scenario where whales are typically surface feeding in coastal, protected waters (Cape Cod Bay). Challenges we encountered include responsiveness in satellite tasking which limited imagery that could be acquired during good weather and sea state conditions in our desired sampling locations, small training dataset sample size to build a robust species-level machine learning detection algorithm, and the effective downsampling of aerial/drone based imagery to augment the training data sets. As a large-spatial-small-temporal scale detection system, satellite-based technology will contribute data from areas that are presently unsampled due range or seasonal weather limitations of our existing detection platforms. Effective development of this detection system is essential to improve our knowledge of NARW distribution and to manage the human activities that currently threaten the species.

Upcalling behavior and patterns in North Atlantic right whales, implications for wind energy development

Davis, G.¹, Tennant, S.², Van Parijs, S.¹

¹Northeast Fisheries Science Center, National Marine Fisheries Service, National Oceanic and Atmospheric Administration, 166 Water Street, Woods Hole, Massachusetts, 02543, USA (genevieve.davis@noaa.gov) ²Under Contract to the Northeast Fisheries Science Center, National Marine Fisheries Service, National Oceanic and Atmospheric Administration, 166 Water Street, Woods Hole, Massachusetts, 02543, USA

Offshore wind energy is rapidly developing in U.S. waters, with construction starting imminently off Southern New England, an important region for many species, including the critically endangered North Atlantic right whale (NARW). A data driven understanding of NARW upcalling behavior is

presented here to help establish proper monitoring protocols for mitigating impacts. Analyses of individual upcalls from two years of acoustic recordings showed that NARWs were detected at least one day every week throughout both years, with highest NARW presence from October through April. Weeks with more days of acoustic presence typically had more hours with calling activity, but the number of upcalls within a day or hour was variable reflective of the social function of the upcall. NARW persistence showed that 95% of the time NARW upcalls will be detected again within 11 days. An evaluation of the time period over which it is most effective to monitor prior-to commencing pile driving activities showed that with one hour of preconstruction monitoring there was only 4% likelihood of hearing a NARW, compared to 74% at 18 hours. As a result, we would recommend 'situational awareness' monitoring for at least 24 hours prior to the start of construction activity.

In the strike zone? Tag data provides a better understanding of dive and surface behavior of North Atlantic right whales in the western Mid-Atlantic

Engelhaupt, D.¹, Engelhaupt, A.², Aschettino, J. M.¹, Bell, J. T.³, Bort Thornton, J.³

 ¹HDR Inc., Virginia Beach, Virginia, 23455, USA (daniel.engelhaupt@hdrinc.com)
 ²Amy Engelhaupt Consulting, Virginia Beach, Virginia, 23455, USA
 ³Naval Facilities Engineering Systems Command, Norfolk, Virginia, 23508, USA

Understanding the overlap with respect to dive and surface behavior of critically endangered North Atlantic right whales (NARW) and a vessel's draft is critical to this species' survival. A multi-year study funded by the U.S. Navy's marine species monitoring program provides an understanding of how endangered and threatened baleen whales utilize the western Mid-Atlantic Ocean waters within and around areas of high anthropogenic activity. Data collection relied on Wildlife Computers SPLASH10-F-333 dive/location LIMPET-configured dart tags designed to collect medium-scale (days to weeks) movement and dive behavior and CATS suction-cup tags recording fine-scale (hours) high-resolution dive/movement/acoustic/video data. A total of three SPLASH10-F-333 tags were attached to three NARW yearlings and one CATS tag was deployed on a pregnant adult female, all off the coast of Virginia. A combined total of 4,130 dives and

surfacing events were recorded across all three LIMPET-tagged whales. Mean maximum dive depth was 19.8 m, mean dive duration was 5.4 min, and mean surfacing duration was 3.7 min. The CATStagged female exhibited a shallower maximum dive depth of 4.4 m, shorter mean dive duration of 2.3 min, and shorter mean surface duration of 1.9 min. Data collected suggests all tagged whales were primarily traveling; though periods of socializing, resting, and/or foraging are likely for some where directed movement was limited. Maximum dive depths combined with histogram data suggest a considerable number of dives are well within striking distance of a large ship's draft. Also of concern is the amount of time whales spent at the surface inbetween dives where they are vulnerable to vessels of all sizes should they remain undetected. The dive and surface behavior data suggest a high degree of overlap with vessel draft that could lead to an unfortunate outcome should whale and vessel occupy the same waters either below or at the surface.

More than just a migration corridor: Important North Atlantic right whale surface-active behaviors observed in the western Mid-Atlantic

Engelhaupt, A.¹, Aschettino, J.², Engelhaupt, D.², Pusser, T.³, Bell, J.⁴, Bort Thornton, J.⁴

 ¹ Amy Engelhaupt Consulting, Virginia Beach, Virginia, 23455, USA (amyengelhaupt@gmail.com)
 ² HDR Inc., Virginia Beach, Virginia, 23455, USA
 ³ Todd Pusser, West End, North Carolina, 27376, USA

⁴ Naval Facilities Engineering Systems Command Atlantic, Norfolk, Virginia, 23508, USA

Historically, the western Mid-Atlantic waters off Virginia and North Carolina have not been the focus of North Atlantic right whale (NARW) research projects. Until recent passive acoustic monitoring results showed otherwise, the conventional understanding of NARW behavior and distribution in this region was primarily thought to be travel through a migration corridor. The acoustic and visual documentation of NARWs outside of the temporal and spatial migration window began to suggest the distribution and behavior of these individuals was not just an unusual occurrence. The latest stock assessment reports state that "the location of much of the population is unknown during much of the year", leading some to speculate the Mid-Atlantic waters could be an important habitat for NARWs. Recent studies led by HDR Inc. in the western Mid-Atlantic

off the coast of Virginia and North Carolina have documented sightings of NARWs from all age classes, and behaviors documented show that individuals are using the area for more than just travel between known feeding and breeding/calving grounds. Survey teams have documented surface active social behavior by groups of three or more individuals on four occasions between 2021 and 2023 using aerial and vessel platforms. Group composition of the surface active groups (SAGs) consisted of all male or male and female. Presence of focal, alpha, beta, and peripheral positioned individuals were noted. In addition to social behavior, indications of feeding have also been observed, such as fluke-updives by all individuals of a group in a loose aggregation; aggregating in an area with other species; observed defecations; and possible skim feeding surface movements. These observations offer support to the hypothesis that the waters of this region are utilized by NARWs for significant activities in addition to traveling.

A comprehensive assessment of drivers of North Atlantic right whale habitat use in the Northeast United States: Beyond C. *finmarchicus*

Evans, T.C.¹, Record, N.², Ross, C.H.², Thorne, L.¹

 ¹ Stony Brook University School of Marine and Atmospheric Sciences, Stony Brook, New York, 11790, USA (taylor.cam.evans@gmail.com)
 ² Bigelow Laboratory for Ocean Sciences, East Boothbay, Maine, 04544, USA

Understanding the drivers of North Atlantic right whale (NARW, Eubalaena glacialis) habitat use is crucial for conservation and management, especially in light of marked shifts in their distribution since 2010. However, less is known about oceanographic and prey drivers of NARW presence south of the Gulf of Maine (GOM), where NARW have recently been detected year-round, or about potential prey species other than Calanus finmarchicus. We used copepod data from the EcoMon program between 1980 - 2019 to examine changes in the abundance and species composition of prev in the Northeast US and assessed copepod trends relative to spring and fall thermal transition. While C. finmarchicus dominated the summer plankton community in the GOM prior to 2010, the area has since become dominated by Centropages typicus in the summer. These changes were driven by both a seasonal decline in C. finmarchicus and an increase in C. typicus. Since 2010, the winter abundance of C.

finmarchicus has been higher south of the GOM (eastern Southern New England) than in other adjacent subregions, which could be linked with the increased winter occurrence of NARW in this region. We observed a spring increase of *C. finmarchicus* in the western GOM, aligning with increased spring NARW presence in the area. We also observed a spring increase in *C. finmarchicus* in the eastern GOM, which has not seen recent increased use by NARW. But since 1980, the eastern GOM has experienced faster shifts in spring and fall thermal transition dates than any other region, hinting that climatic change could be influencing NARW habitat use despite spring prey availability. Spring transition has moved earlier while fall transition has moved later, translating to longer warm seasons. This work highlights the importance of assessing broad spatiotemporal trends in the copepod community to contextualize changes in NARW habitat use.

Update on the North Atlantic right whale Unusual Mortality Event: 2017-Present

Fauquier, D.¹, Moore, M.², McLellan, W.³, Costidis, A.⁴, Durham, K.⁵, Sharp, S.⁶, Landry, S.⁷, Stolen, M.⁸, Pitchford, T.⁹, Jackson, K.⁹, Kolkmeyer, T.¹⁰, Wimmer, T.¹¹, Bourque, L.¹², Daoust, P.Y.¹², Jones, M.¹², Lair, S.¹³, Jalenques, M.¹³, Rotstein, D.¹⁴, Henry, A.¹⁵, Hayes, S.¹⁵, Garron, M.¹⁶, Smith, A.¹⁶, Fougeres, E.¹⁷, Mase-Guthrie, B.¹⁸, Hardy, M.¹⁹, Ratelle, S.¹⁹, Vanderlaan, A.²⁰, Landry, M.²¹, Brill, K.¹, Onens, P.¹, Rowles, T.¹, Spradlin, T.¹, and Wilkin, S.¹

¹National Marine Fisheries Service, Office of Protected Resources, Silver Spring, Maryland, 20910, USA (deborah.fauquier@noaa.gov) ²Woods Hole Oceanographic Institution, Woods Hole, Massachusetts, 02543, USA ³University of North Carolina, Wilmington, Wilmington, North Carolina, 28403, USA ⁴Virginia Aquarium and Marine Science Center, Virginia Beach, Virginia, 23451, USA ⁵Atlantic Marine Conservation Society, Westhampton Beach, New York, 11977, USA ⁶International Fund for Animal Welfare, Yarmouth Port, Massachusetts, 02675, USA ⁷Center for Coastal Studies, Provincetown, Massachusetts, 02657, USA ⁸Blue World Research Institute, Cocoa, Florida, 32922. USA ⁹Florida Fish and Wildlife Conservation Commission, St. Petersburg, Florida, 33701, USA ¹⁰Georgia Department of Natural Resources, Brunswick, Georgia, 31520, USA

¹¹Marine Animal Response Society, Halifax, Nova Scotia, B3H 3A6, Canada ¹²Canadian Wildlife Health Cooperative, Atlantic Veterinary College, University of Prince Edward Island, Charlottetown, Prince Edward Island, CIA 4P3. Canada ¹³ Canadian Wildlife Health Cooperative, Université de Montréal, St. Hyacinthe, Québec, J2S 2M2, Canada ¹⁴Marine Mammal Pathology Services, Olney, Maryland, 20830, USA ¹⁵National Marine Fisheries Service, Northeast Fisheries Science Center, Woods Hole, Massachusetts, 02543, USA ¹⁶National Marine Fisheries Service, Greater Atlantic Fisheries Office, Gloucester, Massachusetts, 01930, USA ¹⁷National Marine Fisheries Service, Southeast Regional Fisheries Office, St Petersburg, Florida, 33701. USA ¹⁸National Marine Fisheries Service, Southeast Fisheries Science Center, Miami, Florida, 33419, USA ¹⁹Fisheries and Oceans Canada, Science Branch, Gulf Region, Moncton, New Brunswick, E1C 5K4, Canada ²⁰*Fisheries and Oceans Canada, Bedford Institute of* Oceanography, Dartmouth, Nova Scotia, B2Y 4A2, Canada ²¹Fisheries and Oceans Canada, Ottawa, Ontario, K1A 0E6, Canada

An Unusual Mortality Event (UME) is defined under the U.S. Marine Mammal Protection Act as "a stranding that is unexpected, involves a significant die-off of any marine mammal population, and demands immediate response." The National Marine Fisheries Service declared a UME for endangered North Atlantic right whales (*Eubalaena glacialis*) starting in 2017, due to elevated numbers of dead and injured whales along the Northwest Atlantic Ocean coast in both the United States and Canada. The leading cause of this UME is human interaction, specifically from entanglements or vessel strikes. The UME is ongoing with 115 known cases to date, including 36 dead, 34 seriously injured, and 45 sublethally injured or ill individuals. Of the 36 confirmed dead whales, 15 were first documented in the United States, and 21 were first documented in Canada. As of July 31, 2023, the breakdown of mortalities by year includes: 17 whales in 2017, 3 in 2018, 10 in 2019, 2 in 2020, 2 in 2021, 0 in 2022, and 2 so far in 2023. Of the 36 dead whales, 21 (58%) were confirmed, probable, or suspected deaths as a direct result of human interactions: 9 entanglements and 12 vessel strikes; 3 were due to unknown causes;

2 were perinatal deaths; and 10 carcasses were not examined. Of the 34 serious injury cases, which involve live free-swimming non-stranded whales that are likely to die from their injuries, 33 (97%) were attributed to human interactions: 31 entanglements and 2 vessel strikes; and 1 was a dependent calf. Of the 45 morbidity cases, which involve live freeswimming sublethally injured or ill whales, 38 (84%) had injuries attributed to human interactions: 36 entanglements and 2 vessel strikes; 5 were in poor body condition; and 2 had injuries of unknown cause. Therefore, of the 115 cases documented (both live and dead), at least 80% (92/115) were the result of entanglements (76) or vessel strikes (16). The latest preliminary population estimate suggests there are fewer than 350 North Atlantic right whales remaining. The many individual whales documented in the UME underscore the gravity of the situation for this endangered species, and highlight the urgency for additional, new, and innovative recovery actions to prevent species extinction.

More information can be found at the National Marine Fisheries Service UME website: (https://www.fisheries.noaa.gov/national/marine-lifedistress/2017-2023-north-atlantic-right-whaleunusual-mortality-event).

Dive behavior of North Atlantic right whales (*Eubalaena glacialis*) in New England waters: Insights from inertial sensor suction cup tagging

Foley, H.¹, Cusano, D.², Conger, L.³, Zadra, C.⁴, Pensarosa, A.⁴, Kerr, I.⁴, Zeh, J.⁵, Parks, S.⁵, Cholewiak, D.³

¹ Integrated Statistics, under contract to the Northeast Fisheries Science Center, National Marine Fisheries Service, National Oceanic and Atmospheric Administration, Woods Hole, Massachusetts, 02543, USA (heather.foley@noaa.gov) ²National Oceanic and Atmospheric Administration (NOAA) Stellwagen Bank National Marine Sanctuary, Scituate, Massachusetts, USA ³Northeast Fisheries Science Center, National Marine Fisheries Service, National Oceanic and Atmospheric Administration, Woods Hole, Massachusetts, 02543, USA ⁴Ocean Alliance, 32 Horton Street, Gloucester, Massachusetts, 01930, USA ⁵ Syracuse University, 900 South Crouse Avenue, Svracuse, New York, 13244, USA

The North Atlantic right whale (*Eubalaena glacialis*) (hereafter "right whale") is known to frequent New England waters, including NOAA-designated critical habitat in the Gulf of Maine and George's Bank. Seasonal concentrations of right whales have been observed throughout management areas in the Great South Channel, as well as consistent, year-round observations in waters south of Nantucket and Martha's Vineyard, "Southern New England" (SNE). Knowledge of the movement and foraging ecology of right whales can inform policy and aid the mitigation of ship strikes and other anthropogenic stressors on the dwindling population. To investigate the underwater behavior of right whales in and around New England waters, we deployed inertial sensor biologging tags (CATS and DTags), attached with suction cups. Between October 2021 and May 2023, we used handheld poles and drones to attach 16 tags on 13 individual right whales. Tagging locations ranged from SNE waters to the Northeast Passage in the Gulf of Maine. Archival data totaled 100+ hours, with four nighttime deployments and individual attachments ranging up to 31 hours (Mean: 6h51m). We tagged juvenile and adult whales of both sexes ranging from 2 to ~45 years of age at time of tagging. Dive behavior varied across individuals and tagging regions. Comparing the animals' position to the regional bathymetry, the majority of tagged animals were presumably diving to or near to the seafloor, to a maximum depth of 130m. Individual dives ranged up to ~20min, with foraging bouts ranging up to 24hr interspersed with shallow, near-surface bouts, lasting up to 2hr. Analyses of the tri-axial accelerometer, magnetometer, and gyroscope sensor data, as well as corresponding video and audio data, where available, will provide further insight into the foraging ecology and underwater movement of right whales in this region of the western North Atlantic Ocean.

Sailing sector - marine mammal impacts and actions: *The Ocean Race marine mammal advisory group*

Foxall, D.¹

¹11th Hour Racing Team, Newport, Rhode Island, 02840, USA (damian.foxall@1degree.us)

As part of The Ocean Race 2022/23, the marine mammal advisory group was established to provide recommendations with regards to the mitigation of collisions during this global event.

The key actions outlined included: 1. SOURCE AND SHARE INFORMATION 2. RACE COURSE RISK ASSESSMENT
 3. LIVE REPORTING
 4. CITIZEN SCIENCE

5. FUTURE SOLUTION DEVELOPMENT

Sourcing information outlined the low reporting rate of marine mammal collisions from the sailing sector. Collaborating with IWC the group is building out an updated database of marine animal strikes.

The Ocean race commissioned a detailed numerical risk assessment for each leg of the round the world race, highlighting areas of high marine animal density, historical strikes, existing regulations, and defining exclusion areas for the race.

A Hazard reporting function was developed within the onboard navigation software to facilitate prompt and accurate reporting of observations, and hazards seen or experienced on the water.

Technical solutions to watchkeeping, and deterrence have been researched, tested and continue to be developed as part of a wider consortium of stakeholders.

The protocols developed are being used to inform guidelines for the sailing sector, through the sports Federation World Sailing, and other organizations.

The effects of North Atlantic right whale fishery closures on entanglement risk to other large whales in the Gulf of St. Lawrence

Friedman, A. ^{1,2}, Cole, A.K.¹, Mayette, A.¹, Jian-Javdan, S.¹, Brillant, S.W.^{1,3}

 ¹ Canadian Wildlife Federation, Halifax, Nova Scotia, B3H 4R2, Canada (alexandraf@cwf-fcf.org)
 ² Department of Marine Affairs, Dalhousie University, Halifax, Nova Scotia, B3H 4R2, Canada
 ³ Department of Oceanography, Dalhousie University, Halifax, Nova Scotia, B3H 4R2, Canada

Since 2018, time-area closures have been implemented in Canadian waters to reduce entanglements of North Atlantic right whales (NARW) in fixed-gear fisheries, particularly the snow crab fishery. Other large baleen species also occur in the Gulf of St. Lawrence (GSL) and face similar risks of entanglement from fixed-gear fisheries. These include endangered blue whales, fin whales (special concern), and humpback whales, the second most commonly entangled baleen whale in Atlantic Canada, and other studies have shown the

rate of entanglement for these whales in the GSL are vastly underestimated (Ramp et al 2021). The goal of this study was to estimate the risk of entanglement in snow crab gear for these other species, and to quantitatively evaluate the potential change in risk due to the NARW time-area closures. Distributions for each species were based on annual sightings (2015-2022) using a location uncertainty model and combined with snow crab logbook data to estimate entanglement risk. The average risk of entanglement for blue, fin, and humpback whales was estimated for the years prior to the implementation of fisheries management measures (2015-2017) and compared to the entanglement risk estimate for each year with time-area closures (2018-2022) to identify the change. These results provide important information on the effects of fisheries management measures on non-target whale species.

The probability of a lethal vessel strike for large whales: An update of available data and models to improve risk assessment

Garrison, L.P.¹, Lisi, N.E.², Gahm, M.², Good, C.P.², Patterson, E.M.²

 ¹ Southeast Fisheries Science Center, Marine Mammal and Turtle Division, National Marine Fisheries Service, 75 Virginia Beach Dr., Miami, Florida, 33149, USA (Lance.Garrison@noaa.gov)
 ² Office of Protected Resources, National Marine Fisheries Service, National Oceanic and Atmospheric Administration, 1315 East-West Highway, Silver Spring, Maryland, 20910, USA

Vessel strikes are among the leading anthropogenic sources of mortality and serious injuries for large whales globally and specifically for North Atlantic Right Whales. Models that quantify the risk of vessel strike mortality are valuable tools for assessing the spatiotemporal variability in risk and evaluating alternative management strategies. One key component of these models is the relationship between vessel speed and the likelihood that a vessel strike will result in serious injury or mortality of a large whale. The data used to inform this relationship has been garnered primarily through direct reports of the outcomes of vessel-whale interactions and were last updated in 2013. In this study, we reviewed and updated available data on vessel-whale interactions from the east and west coasts of North America. This expanded the number of available records from 90 to 239, and this larger dataset allowed us to explore the effects of region, species, and vessel size class, in addition to vessel speed, on the likelihood of

mortality given a vessel strike. We applied a logistic regression model and found that species, vessel size class, and vessel speed were important explanatory factors. As expected, large ocean-going vessels had a higher likelihood of a lethal outcome given a strike than smaller vessels at all speeds. In addition, humpback whales had a lower likelihood of a lethal interaction than other large whale species; however, it is possible that this effect is confounded with vessel size. Vessel speed remained an important factor for all vessel size classes, and reducing vessel speeds is predicted to significantly reduce the likelihood of a lethal vessel strike. These updated data and models can be used to improve quantitative risk assessments and account for the effects of both vessel size and vessel speed on the lethality of vessel strikes of large whales.

Overview of the smartWhales Initiative

Giugni, L.¹; Kirby, M.¹; Crevier Y.¹; Austin, D.²; Hardy M.²; Mckercher, K²; Posluns, H.³; Nolet, V.³; Bois, C.³

 ¹ Canadian Space Agency (CSA), Longueil, Quebec, Canada (laurent.giugni@asc-csa.gc.ca)
 ² Department Fisheries and Oceans Canada (DFO), Ottawa, Ontario, Canada
 ³ Transport Canada (TC), Ottawa, Ontario, Canada

Following mortalities of North Atlantic right whales (NARW) in Canadian waters in 2017 and 2019, the Government of Canada (GoC) implemented a world class surveillance and dynamic management program to support the conservation and protection of this endangered species. A variety of tools to detect and monitor NARW are employed by the GoC and its partners, including aircraft, drones, vessel surveillance, as well as acoustic and infrared technologies. The GoC also contributes to the research and development of new technologies that could support these surveillance and dynamic management measures. To that end, the Canadian Space Agency (CSA), the Department of Fisheries and Oceans Canada (DFO) and Transport Canada (TC), developed the smartWhales initiative. This \$5.3 million investment in research and development directed at five industry-led consortia has the goal of advancing innovative space-based solutions that could enhance Canada's ability to detect and monitor the presence of NARW in Canadian waters and potentially predict their distribution. SmartWhales is another example of actions taken by the GoC to reduce the risk of threats to NARW, including entanglement in fishing gear and collisions with vessels.

To fuel innovation and share knowledge and expertise, each consortium has built a team of experts from academia, industry, non-governmental and international organizations to carry out their projects. The five project teams are led by: Global Spatial Technology Solutions Inc. (GSTS), Hatfield Consultants Ltd., Fluvial Systems Research Inc. (FSR), Arctus Inc., and WSP Canada Inc. The project activities began in January 2021 and will extend to January 2024. The consortia have made significant progress and generated some interesting developments and promising preliminary results, including for example, the identification of individual NARW from satellite imagery. The results of this research may support future dynamic management and regulatory measures of NARW in Eastern Canadian waters, thereby increasing their protection and furthering their recovery.

NOAA Fisheries role in vessel strike mitigation moving forward

Good, C.P.¹; Patterson, E.M.¹; Adams, J.¹; Lisi, N. E.¹; Gahm, M.¹; Bettridge, S.¹; Di-Lernia, M.¹

¹ Office of Protected Resources, National Marine Fisheries Service, Silver Spring, MD, 20910, USA (caroline.good@noaa.gov)

Collisions with vessels continue to harm large whale species globally. The recovery of some of the most endangered whale species including North Atlantic right whales, Rice's whales and Southern Resident killer whales, is hampered by impacts from vessels. NOAA Fisheries, and our federal partners, are in a unique position to lead efforts to address this problem holistically. As we come to better understand the breadth of vessel impacts and the growing density of vessel traffic in whale habitats, NOAA Fisheries is laying groundwork to more effectively lead mitigation planning and implementation. The agency is creating a standardized national vessel strike database to archive detailed data about strike events in U.S. waters. This will help us to better quantify national, regional, and species-specific trends and identify commonalities among strike events involving certain vessel types or operational conditions. Congress has taken an interest in vessel collisions and recent legislation included requirements for NOAA Fisheries to initiate grant programs for ports and enhance monitoring for whales to support vessel strike reduction efforts. NOAA is also working to expand the tools available to address large whale collisions beyond speed reduction and vessel routing

measures and is investing in organizational and research efforts to develop and operationalize technologies that may aid in reducing vessel strike risk. Frequently, ancillary benefits from vessel speed reduction programs such as ocean noise reduction, lower pollution emissions and protections accruing to non-target species, are not fully recognized or monitored. Public interest in addressing strikes remains high and the agency has received numerous petitions calling for action to address vessel strike risk across the country. NOAA Fisheries is making significant investments in, and is well positioned to lead, vessel strike mitigation efforts and serve as a template for global action on this pervasive conservation issue for large whales.

North Atlantic right whale Catalog update and whale naming results

Hamilton, P. K.¹, Howe, K.R.¹, Knowlton, A. R.¹, Marx, M. K.¹, McPherson, K.D.¹, Pettis, H.M.¹, Robinson, K.M.¹, Vance, S.L.¹, Warren, A.M.¹, Zani, M.A.¹

¹Anderson Cabot Center for Ocean Life at the New England Aquarium, Central Wharf, Boston, Massachusetts, 02110, USA (phamiltn@neaq.org)

Each year the New England Aquarium provides an update of the status of the photo-identification Catalog which they manage for the Consortium. This update will include: the number of animals currently in the Catalog, their age and sex and whether they are presumed alive or dead; the number of sightings and images contributed in the last year; new animals added to the Catalog; the matching status of the data by year; and an overview of recent births, mortalities and entanglements (although details of the latter two will likely be provided by other presenters). Also, comparisons of data submission and number of whales alive historically will be presented. To ensure that the most up-to-date data are provided, these numbers will be calculated in mid-October and therefore the results are not provided in this abstract. Given the large number of researchers that utilize the Catalog data, it is important to provide annual summaries of the status of available data so that these researchers can determine appropriate research objectives. Lastly, the final results of the Consortium whale naming effort will be presented.

Increasing whale detection capacity in the Canadian Atlantic waters by utilizing thermal land- and vessel-based automatic detection and classification systems

Houstin, A.¹, Richter, S.², Winterl, A.², Baille, L.¹, Brandicourt, I.¹, Ochs, M.¹, Lecavalier, L.³, Nolet, V.³, Vanderlaan, A.S.M.⁴, Zitterbart, Z.P.^{1,2}

¹ Applied Ocean Physics and Engineering Department, Woods Hole Oceanographic Institution, Woods Hole, Massachusetts, 02543, USA (aymeric.houstin@whoi.edu)

² Department of Physics, Friedrich-Alexander-University Erlangen-Nürnberg, Erlangen, 91054, Germany

³ Transport Canada Innovation Centre, Ottawa, K1A 0N8, Canada

⁴ Fisheries and Oceans Canada, Bedford Institute of Oceanography, Dartmouth, Nova Scotia, B2Y 4A2, Canada

Vessel strikes are one of the major known threats to North Atlantic right whales (NARW - *Eubalaena glacialis*) and mitigation efforts are key to improve their protection in particular while they are transiting within or in close proximity to busy shipping lanes. We previously showed in many pilot studies that thermal imaging is a reliable method to detect surfacing whales within several kilometers of the observer.

To validate the effectiveness of a cost-efficient infrared (IR) detection system to inform vessel management measures and evaluate its capacity to reliably detect whales - especially NARW -, we deployed six thermal imaging whale detection systems both land- and vessel-based, for detection and identification of cetaceans in Canadian Atlantic waters, across the Cabot Strait in the Gulf of St. Lawrence, along the migration path of the critically endangered NARW.

We find that during an entire year of deployment (2022-2023), the systems reliably detect whales at distances of 3 - 4 km, with maximum detection ranges exceeding 10 km. Furthermore, preliminary results indicate the systems' capability to provide data (thermal and video) to identify up to 84% of detections on a family level and 43% on species level. Noteworthy, on over more than 2000 identified detection events, none appeared to be a NARW, hypotheses being discussed herein. Being a cost-efficient approach with round the clock availability, our results suggest that thermal imaging-based detection systems provide a valuable addition to traditional monitoring approaches, such as passive acoustic monitoring, survey flights and marine mammal observers by supplementing their main limitation. However, sufficient ocean coverage is needed to detect animals as rare as NARW. As such, IR systems need to be placed strategically on land, or on several vessels regularly traversing the critical habitat.

Alternative ecotourism as an example of how whale watch companies can support right whale protection

Howes, L.^{1,2}, Robbins, J.³

¹ Boston Harbor City Cruises, 1 Long Wharf, Boston, Massachusetts, 02110, USA (laura.howes@cityexperiences.com) ² Biology Department, University of Massachusetts Boston, 100 Morrissey Blvd, Boston, Massachusetts, 02125, USA ³ Curtar for Constal Studies 5 Hohem Anoma

³ Center for Coastal Studies, 5 Holway Avenue, Provincetown, Massachusetts, 02657, USA

Vessel strikes are one of the primary causes of injury and death to North Atlantic right whales. Whale watching overlaps spatially with spring right whale distribution in Cape Cod and Massachusetts Bays, but also contributes to whale-related public education, opportunistic data whale collection and the economy of eastern Massachusetts. In 2023, right whale presence prompted increased numbers of Voluntary Slow Zones in Massachusetts Bay and there were proposed modifications to the North Atlantic Right Whale vessel speed rule (50 CFR 224.105). Significantly reduced vessel speeds restrict the possible range of operation and so alternative solutions are needed to balance seasonal risks to right whales with public interest in whale watching and economic impacts to the whale watching industry. Boston Harbor City Cruises (BHCC), which operates the New England Aquarium Whale Watch, conducts whale watches in coastal waters off Massachusetts between March and November annually. This year, BHCC delayed their usual spring whale watching schedule by two months in order to avoid right whales and remain closer to Boston. The new ecotourism cruises, which focused on coastal wildlife and education about right whale conservation efforts, were provided as an alternative cruise option. These alternative cruises sold 20.8% of the passenger count compared to the prior 2022 year of typical spring whale watches. This pilot year of alternative ecotourism is an example of how whale watch companies can support right whale protection while continuing to operate. Similar programs, if adopted

where needed across the whale watch industry, would benefit right whales and stakeholders, particularly in the event that proposed speed regulations become mandatory.

Understanding the energetic importance of Cape Cod Bay to the North Atlantic right whales

Hudak, C.A.¹, Stamieszkin, K.², Mayo, C.A.¹

¹Center for Coastal Studies, 5 Holway Ave., Provincetown, Massachusetts, 02657, USA (chudak@coastalstudies.org) ²Bigelow Laboratory for Ocean Sciences, East Boothbay, Maine, 04544, USA

Changes in the distribution of marine organisms due to shifting oceanographic conditions present a major challenge for specialist species with a narrow range of preferred prey. For one such endangered species the North Atlantic (NA) right whale (Eubalaena glacialis) - the impacts are life threatening, with increased acute mortality in new and unprotected feeding grounds. The right whales' feeding morphology limits them to filtering zooplankton. particularly lipid-rich copepods. While NA right whales feed throughout the northwestern NA, Cape Cod Bay (CCB) has become their most consistent known feeding habitat. Using a 19-year zooplankton times series in CCB, we found that a succession of three dominant copepod taxa - Centropages spp., Pseudocalanus complex, and Calanus finmarchicus provided a high-calorie resource over the latewinter/early spring, and that right whales targeted aggregations of numerically non-dominant prey, relative to the bay-wide zooplankton resource composition. During periods of high bay-wide Centropages spp. concentrations, right whales fed on high-calorie patches of *Pseudocalanus* complex and *Centropages* spp.; and when *Pseudocalanus* complex dominated the zooplankton community, right whales fed on patches of *Pseudocalanus* complex and *C*. finmarchicus. Finally, when C. finmarchicus dominated the zooplankton resource, in particular copepodite stage III, right whales fed upon highcalorie patches of C. finmarchicus stages IV and V. Between 2013 and 2022, the mean caloric density consumed by skim feeding right whales was substantially higher $(3,237 - 4,590 \text{ calories m}^{-3})$ than the bay-wide mean caloric resource (225 - 508)calories m⁻³). While the caloric values of both the inpath samples and bay-wide resource show an increasing trend through the right whale season in CCB (p < 0.001), the annual trend is zero, indicating

a stable feeding habitat. Understanding the prey resource in this region may help us predict other future feeding habitats, and whether CCB will remain a key resource for these whales.

A glider-mounted shadowgraph camera for measuring pelagic copepod abundance and distribution in North Atlantic right whale habitat

Hynes, N. J.¹, Reiss, C. S.², Cutter Jr., G. R.², van der Meer, J.³, Chaumont, E.¹, Davies, K. T. A.¹

¹Department of Biological Sciences, University of New Brunswick Saint John, Saint John, New Brunswick, E2K 5E2, Canada (natasha.hynes@unb.ca) ²Southwest Fisheries Center, National Oceanographic and Atmospheric Administration, La Jolla, California, 92037, USA ³Coastal Environmental Observation Technology and Research, Dalhousie University, Halifax, Nova Scotia, Canada, B2Y 4T5

Calanoid copepods make up much of the diet of the critically endangered North Atlantic right whale (NARW, Eubalaena glacialis), who has been known to seek out patches with high densities of large, latestage, lipid-rich copepods in the genus Calanus. NARW forage in underwater fields comprised of *Calanus* patches, and these fields are challenging to sample over wide areas or long (e.g., seasonal) periods. Our understanding of the scales at which these fields occur, and their dynamics, are therefore limited. Our laboratory has been experimenting with using zooplankton sensors on profiling gliders as a tool to sample whale prey fields because gliders can sample continuously for months. This study aims to test the performance of a Slocum glider-mounted shadowgraph camera system to quantify pelagic copepod distribution and abundance from images collected *in-situ*, with a special focus on late-stage Calanus finmarchicus. Test deployments in September 2022 collected image profiles in Grand Manan Basin, Bay of Fundy, Canada. A multiple opening-closing net system and an Underwater Vision Profiler 6 (UVP6) collected ship-based biological samples and image data, respectively, in tandem with shadowgraph-glider deployments. Taxonomic composition and concentration were obtained from the biological samples via microscopy, the UVP6 via manual annotation in EcoTaxa, and the shadowgraph via manual annotation in Video and Image Analytics for Multiple Environments (VIAME). We present preliminary data comparing

the vertical distribution of copepods across the three sampling devices. The medium-term goal of this project is to add the shadowgraph camera as a sensor to a fleet of gliders operating in Atlantic Canada to autonomously sample zooplankton communities concurrently with NARW.

Detection range estimates of glider-recorded baleen whale calls in proximity to Gulf of St. Lawrence shipping lanes

Indeck, K.L.¹, Gehrmann, R.², Richardson, A. L.¹, Barclay, D.², Baumgartner, M.F.³, Nolet, V.⁴, Davies, K.T.A.¹

¹University of New Brunswick, Saint John, New Brunswick, E2K 5E2, Canada (katherine.indeck@unb.ca)
²Dalhousie University, Halifax, Nova Scotia, B3H 4R2, Canada
³Woods Hole Oceanographic Institute, Woods Hole, Massachusetts, 02543, USA
⁴Transport Canada Innovation Centre, Ottawa, K1A 0N8, Canada

Acoustically equipped underwater gliders are an integral tool for determining the presence, distribution, and behavior of vocally active cetacean species. However, translating acoustic detections into meaningful management action often requires knowledge about the proximity of calling animals to the recording platform and, therefore, the threat being managed (e.g., vessel presence in shipping lanes). Nevertheless, many factors (e.g., environmental conditions, bathymetry, recording platform depth, calling whale depth, detection methodology, and the acoustic properties of a call) influence the detection distance of any given call, meaning that estimates of detection probability are often regionally specific and only generally applicable across study sites. In the fall of 2019, a Slocum glider and two bottommounted acoustic recorders were deployed across the Honguedo Strait and associated traffic separation scheme in the Gulf of St. Lawrence (GoSL), Canada. We conducted a manual analysis of the archival audio, to examine variations in the spatial, temporal, and acoustic distributions of North Atlantic right, blue, and fin whale calls. Analyses of detections highlight that their movements in this seasonally important region overlap with a high volume of vessel traffic, putting them at increased risk for ship strike. To better quantify this risk, we are developing a model to estimate the volumetric detection range of glider-recorded baleen whale calls that is parameterized for conditions in the Laurentian

Channel of the GoSL. This will give us a finer-scale understanding of whale distribution in relation to the shipping lanes based on acoustic detections, and the model itself may be a widely applicable postdeployment tool in both this and other regions. As such, these results could aid continued efforts to minimize vessel-related morbidity and mortality of vulnerable baleen whale species in the Gulf of St. Lawrence.

Quantifying entanglement risk of North Atlantic right whales in Canadian lobster fisheries

Jian-Javdan, S.¹, Cole, A.K.¹, Mayette, A.¹, Brillant, S.W.^{1,2}

 ¹ Canadian Wildlife Federation, 350 Michael Cowpland Drive, Kanata, Ontario, K2M 2W1, Canada (shivaj@cwf-fcf.org)
 ² Department of Oceanography, Dalhousie University, Halifax, Nova Scotia, B3H 4R2, Canada

The first fisheries management measures aimed at mitigating entanglement of North Atlantic right whales (NARW) in Canadian waters primarily focused on fishing gear from the southern Gulf of St. Lawrence (GSL) snow crab fishery. Since then, the Government of Canada has extended these measures to include all non-tended fixed gear, which includes lobster gear. A quantitative evaluation was conducted on entanglement risk contributed by Canada's lobster fisheries from the Bay of Fundy, Scotian Shelf, Cape Breton, and the southern Gulf of St. Lawrence. This study examined 23 lobster fishing areas (LFAs 20-38) that are actively fished by more than 6,000 harvesters. Lobster buoyline (i.e., vertical lines connecting surface buoys to traps on the seafloor) distribution was calculated by combining the results of a survey of fish harvesters with commercial logbook data. The survey provided regionally specific information on the use of single traps (single endline) versus trawls (two endlines per trawl), the number of traps per trawl, seasonal differences in gear configurations, and the average depth fished. This evaluation provided the first estimate of endline distribution in the Canadian lobster fishery, which was combined with a NARW occurrence model using sightings from 2015-2021 to produce quantitative entanglement risk estimates for lobster fishing throughout the Maritime provinces. These were used to assess changes in risk during this study period. Our results make important contributions to knowledge of the entanglement risk landscape of Canadian trap fisheries to NARW.

The southern Gulf of St. Lawrence as foraging habitat for the North Atlantic right whale

Johnson, C.L.¹, Plourde, S.², Sorochan, K.A.¹, Brennan, C.E.¹, Le Corre, N.³, Helenius, L.K.¹, Perrin, G.²

¹Fisheries and Oceans Canada, Bedford Institute of Oceanography, Dartmouth, Nova Scotia, B2Y 4A2, Canada (Catherine.Johnson@dfo-mpo.gc.ca) ²Fisheries and Oceans Canada, Institut Maurice-Lamontagne, Mont-Joli, Québec, G5H 3Z4, Canada ³Fisheries and Oceans Canada, Northwest Atlantic Fisheries Centre, St. Johns, Newfoundland and Labrador, A1C 5X1, Canada

The spatial distribution of North Atlantic right whales (NARW) on northwest Atlantic foraging grounds shifted in the early 2010s, with more observations during spring and summer in the southern Gulf of St. Lawrence (sGSL) since 2015. The sGSL is a shallow shelf bounded by the Québec, New Brunswick, and Nova Scotia coasts and the deep Laurentian Channel. In this presentation, we synthesize recent DFO fieldand model-based research on NARW prey dynamics in the sGSL, focusing on prey supply and aggregation processes. Three species of Calanus spp. copepods, the preferred prey for NARW, are seasonally abundant in the sGSL. During fall and winter, when Calanus spp. are in diapause in deep water, Calanus spp. abundances are low in the sGSL. Transport from the Laurentian Channel, mainly via the Gaspé Current, resupplies the sGSL when Calanus emerge from diapause and return to the near-surface. Calanus hyperboreus and C. glacialis are transported into the sGSL first during their active period (ca. March-June), while immigration of *C. finmarchicus* extends from ca. March through the summer months. The magnitude of resupply depends on upstream concentrations and circulation patterns during the Calanus spp. active periods. Aggregation of copepods to high densities required for NARW feeding can occur through interactions of vertical movements and local circulation features or barriers (e.g., the seafloor). Dense near-bottom layers of C. hyperboreus, with energy levels near the threshold for profitable NARW foraging, are observed in the sGSL as early as mid-May, and dense mixed-species layers are observed locally in the sGSL in summer. The density of near-bottom prey layers can be dynamic at short time scales, likely due to low local retention. Characterizing processes driving distribution and dynamics of Calanus spp. in the sGSL provides a basis for assessing foraging habitat and its vulnerability to future change.

Vessel strike forensics of right whales - a review of methodology and new findings

Kamen, P.¹, Knowlton, A.²

 ¹ Surface Propulsion Analysis, 1224 Campus Drive, Berkeley, California, 94708, USA
 (pk@well.com) http://www.SurfacePropulsion.com
 ² Anderson Cabot for Ocean Life, New England Aquarium, Central Wharf, Boston, Massachusetts, 02110, USA

One significant human impact to right whales is propeller strikes. Wound dimensions have been approximated in some cases using whale growth curves and crude photogrammetric assessment or by direct measurement on carcasses. By linking wound dimensions to propeller diameter and other details, these can be tied to likely vessel characteristics and their typical mode of operation. Using techniques that have been applied in human and manatee forensics and a prior right whale study, three approaches are further investigated in the current study.

Method 1: Propeller size is estimated by assuming a circular disk swept by the propeller blades, and projecting this circle into the plane of the whale injury surface so that it matches the visible length and estimated/known depth of the wound. Graphically, this will appear as an ellipse with a segment that is mostly congruent with the wound trace on the whale. The diameter of the ellipse is the estimated propeller diameter.

Method 2: When significant curvature of the wound is not evident, the depth to which the propeller blades embed in the whale can be estimated by the degree of "sigmoid" shape in the wound trace. This is a consequence of the helical generating shape of all propellers; the direction of the cut through the whale tissue changes as the propeller becomes more deeply embedded.

Method 3: Propeller diameter and vessel size can be very roughly approximated as a function of longitudinal wound spacing and typical ratios of propeller parameters.

None of these methods has proved to be particularly precise in that they do not yield the propeller and vessel "fingerprint" that is desired. However, by employing various rules of thumb about propellers and vessel length, some useful, if highly

approximate, estimates regarding the size of vessel involved in a given whale strike can be inferred.

Preliminary results from the deployment of high-resolution inertial sensing tags and collocated prey field analysis of North Atlantic right whales in the Gulf of St Lawrence

Kirkham, J.¹, Fortune, S.¹, Frith, R.¹

¹Dalhousie University, Department of Oceanography, 1355 Oxford Street, Halifax, Nova Scotia, B3H 4J1, Canada (jkirkham@dal.ca)

In the summer of 2023, the Fortune lab at Dalhousie University in collaboration with the University of New Brunswick and Canadian Wildlife Federation began a multi-year biologging and prey field assessment project in the Gulf of St Lawrence. Along with collaborators from NOAA, New England Aquarium, the University of New Brunswick and Canadian Whale Institute our research team was able to deploy 4 high resolution biologging tags for a total of 21 hours and 21 minutes. Individual tag deployments lasted 1h4m; 2h1m; 7h16m and 11h. To this point one individual tagged has been photoidentified by NEAq staff, the 7h16m deployment on a reproductively active 15-year-old female Bocce (#3860) the 2008 calf of 2040. Preliminary analysis of the time-depth recorder from the tagged whales indicates near continuous deep dives to near the seafloor. During these presumed feeding bouts, the whales spent the majority of their time within 5m of the surface or sea floor, with steep ascents and descents between the two. Only the 11h deployment indicated different movement patterns, displaying a shift in behaviour at approximately 18:30 local time when the individual ceased continuous deep diving and shifted to shorter dives to approximately 10m, this behaviour continued until the tag detached at approximately 23:50 local time, with only three dives deeper than 10m in the intermediate time. Tagged and untagged whales were focal followed and oceanographic sampling was undertaken in the fluke print of whales exhibiting high fluking dives, an indicator of foraging. Oceanographic sampling consisted of a cage which included a conductivitytemperature-depth sensor (CTD) and optical plankton counter (OPC); a second cage mounted with an underwater vision profiler (UVP); and a bongo net.

Two overnight stations were established at locations where whales were observed to be feeding, preliminary analysis of these stations indicates the presence of diurnal vertical migration. Oceanographic sampling also occurred at previously sampled stations and at stations identified as within or near to suspected biogenic slicks.

A review of vessel strikes of right whaleswhen, where, what types of vessels, and impact to whales

Knowlton, A.¹, Kamen, P.²

 ¹ Anderson Cabot for Ocean Life, New England Aquarium, Central Wharf, Boston, Massachusetts, 02110, USA (aknowlton@neaq.org)
 ² Surface Propulsion Analysis, 1224 Campus Drive, Berkeley, California, 94708, USA

Vessel strikes of right whales have resulted in blunt force trauma, gashes, and propeller cuts. Based on necropsies and photographs of whale injuries, a total of 113 cases interactions have been documented from 1972 through July 2023. Very few cases can be directly linked to the vessel involved unless the strike was reported. In some cases, forensic techniques have been applied to determine estimated propeller diameter and vessel size range when propeller cut dimensions are available. For the 92 cases with external propeller cut injuries, less than half the cases were able to be forensically assessed by Alex Costidis with additional analyses provided by Paul Kamen to determine vessel size range. We compared the estimated findings with the small number of known right whale cases to evaluate the three different approaches described by Kamen. Using these findings, we clustered images of cases into estimated vessel size ranges from less than 40 feet to greater than 400 feet to see if patterns emerged that would allow us to categorize cases where the collection of cut measurements was not feasible. Based on these estimated vessel sizes, we assessed the nature of the impacts observed and their effect on individual whale outcomes as well as the impact on reproduction. We also applied an allocations approach to provide insights into where these strikes occurred. Although measurements of propeller cut dimensions has its challenges, especially when a carcass is not in hand, there are patterns that have emerged with these studies which may be valuable for estimating the vessel size range of strikes of all large whales.

Exploring overlap between NARW and ocean features: An autonomous-based oceanographic and ecological baseline

Kohut, J.¹, Saba, G.¹, Nazzaro, L.¹, Baumgartner, M.², Wilder, J.², Lawrence, K.³, McGarigal, C.⁴

 ¹ Center for Ocean Observing Leadership, Department of Marine & Coastal Sciences, Rutgers University (kohut@marine.rutgers.edu)
 ² Biology Department, Woods Hole Oceanographic Institution, Massachusetts, USA
 ³ Clean Energy Division, New Jersey Board of Public Utilities
 ⁴ Division of Science and Research, New Jersey Department of Environmental Protection

The U.S. federal government has set a goal of deploying 30 GW of offshore wind electricity generation by 2030. On the continental shelf off New Jersey, including the planned offshore wind energy areas that will play a critical role in achieving this goal, the ocean is characterized by remarkable variability across time scales from days to seasons to decades. This drives an equally variable ecosystem from primary producers to highly migratory marine mammals. With offshore wind construction scheduled to begin within the next year, it is critical that oceanographic and ecological monitoring begins quickly and considers time scales of natural variability from seasons to years. Our team has collected decades of data from satellites (e.g. surface temperature, surface chlorophyll), high-frequency radar (surface currents), and gliders (e.g. sub-surface temperature). Several glider deployments have been equipped with passive acoustic whale monitoring systems, providing whale detections that can be associated with concurrent measurements of surrounding environmental features. Building on this effort, we are initiating a more comprehensive "ecoglider" program that will contribute to the existing baseline dataset of oceanographic and ecological parameters to provide information relevant to ongoing change in this productive ecosystem. Deployed gliders will include a full complement of sensors to map oceanographic and ecological variables from phytoplankton to marine mammals, including temperature, salinity, pH, chlorophyll-a, dissolved oxygen, and others. Ecological sensors include a passive acoustics sensor for North Atlantic Right Whale (NARW) detection, echo sounders to detect fish and zooplankton, and telemetry to track tagged species. These data, with additional concurrent NARW and ocean observatory data, offer an unprecedented opportunity to explore the overlap between oceanographic features and the distribution

of NARW. This presentation will share initial results of habitat feature overlap with NARW seasonal migrations through the New York Bight and an overview of the upcoming baseline monitoring effort.

High variability in Bay of Fundy zooplankton 2006-2022

Koopman, H. N.^{1,2}, Westgate, A. J.^{1,2}, Guarino, K. M.²

¹Grand Manan Whale & Seabird Research Station, Grand Manan, New Brunswick, E5G 1A1, Canada (Koopman.heather@gmail.com) ²University of North Carolina Wilmington, Wilmington, North Carolina, 28403, USA

Zooplankton form the foundation of the food web in many marine ecosystems and are particularly important for filter-feeding species such as the North Atlantic Right Whale (NARW). We monitored the summer zooplankton community in one of the NARW's historically critical habitats, the Bay of Fundy (BoF), from 2006-2022. We sampled zooplankton weekly or biweekly in August and September in the Grand Manan Basin (~180 m) using a vertically deployed bongo net. Traditionally, the BoF's zooplankton community has been dominated by Calanus finmarchichus, specifically the C5 stage that contains an energy-rich oil sac reserve and is targeted by NARW for their high caloric value. From 2006-2010, C5s were dominant (representing >60% of all zooplankton) and present in fairly consistent numbers, but after 2010, three big changes were observed. First, C5 average annual abundance became highly variable from year to year, ranging from ~10% to 170% of the 2006-2010 values. Second, tows in some years (2012, 2018, 2020, and 2022) were dominated by other species, namely Centropages, which is a much smaller zooplankton without an oil sac. Third, individual C5s were smaller than in previous years. In the most recent years (2021-22), average C5 numbers were 46% of the 2006-2010 C5 values. Since 2006-2010, C5 abundance has declined at an average rate of 3.6% per year, and C5s now only represent 28% of total zooplankton. Other authors have suggested that the C5 decline has led to the shift of NARW from the BoF to the Gulf of Maine, and it would appear in recent years that copepod populations not recovered to the stable and predictable high numbers of 2006-2010, and are still declining overall. In addition, *Centropages* and other species are now dominating this system, likely having large implications for nutrition in NARW and other filter feeders in the BoF.

Applying an individual movement model to quantify dynamic habitat use of North Atlantic right whales

Kreuser, A.¹; Meyer-Gutbrod, E.¹

¹University of South Carolina, Columbia, South Carolina, 29208, USA (akreuser@seoe.sc.edu)

Rapid warming in the Northwest Atlantic has caused declines of North Atlantic right whale prey, late-stage Calanus finmarchicus, in historic and protected foraging areas. To improve our understanding of habitat selection and inform future monitoring efforts and protections, an investigation of right whale movement patterns and foraging success in a warming environment is needed. Annual right whale distribution and number of births in the population have been linked to fluctuations in the abundance of late-stage zooplankton prey; however, patterns of individual foraging behavior and reproductive success in relation to changes in the physical oceanographic environment have not been investigated. The North Atlantic right whale population has been monitored since 1980, and individuals can be identified by unique callosities and markings. Using consecutive sightings of these known individuals from 1977-2021, Brownian bridge movement models have been applied to quantify potential habitat use for each track incorporating movement variance and time in between sightings of tracks with ≥ 2 consecutive sightings (number of sightings = 59,429; number of tracks = 18,284). By summing the habitat utilization produced from these tracks, movement patterns emerge as individuals transition between habitats, allowing habitat use to be quantified beyond stationary sightings. By comparing estimated residence time in known habitats as well as expected habitat use between sightings on seasonal, annual, and decadal timescales, provides insight into right whale behavior in response to environmental changes, such as prey availability. This modeling approach provides a non-invasive method to improve spatial distribution predictions and understand habitat use in intermittently observed animals, which is valuable for populations such as right whales for which tagging studies are not feasible due to logistics, cost, or risk of infection.

Whale Insight: A tool in support of advancing science communication for the North Atlantic right whale in Canada

Labbé, A.¹, Ratelle, S.², Zhou, R.¹, McKercher, K.¹, Pisano, O.¹, Vanderlaan, A.S.M.³

 ¹Fisheries and Oceans Canada, National Headquarters, 200 Kent Street, Ottawa, Ontario, Canada (adele.labbe@dfo-mpo.gc.ca)
 ²Fisheries and Oceans Canada, Gulf Fisheries Centre, 343 Université Avenue, Moncton, New Brunswick, Canada
 ³Fisheries and Oceans Canada, Bedford Institute of Oceanography, 1 Challenger Drive, Dartmouth, Nova Scotia, Canada

Whale Insight was launched in May 2022 by Fisheries and Oceans Canada (DFO) to support the near-real time dissemination of validated North Atlantic right whale (NARW) detections, both visual and acoustic, to decision makers, researchers, stakeholders, and the public. Modeled after WhaleMap (Johnson et al. 2021), Whale Insight is a publicly accessible, online visualization tool focusing on displaying near-real time detections of NARW in Eastern Canadian waters made by a variety of contributing partners. Detections for other large whale species are also displayed although visual observations are not consistently available in nearreal time. Canadian resource managers at DFO and Transport Canada use these detections daily to trigger fishing area closures and vessel slowdowns. As such, Whale Insight continues to be instrumental in facilitating the dynamic management and protection of NARW in Canadian waters, while also serving as a survey planning resource and communication, education, and outreach tool for the general public, maritime and fishing industries, and their communities. Here we provide an overview of the Whale Insight tool and highlight the successes, challenges, and lessons learned over the past year while facilitating the visualization of near-real time data to inform dynamic decision making for the NARW. We also present our future plans for the platform, which include architecture improvements and options to build and export customized maps.

Fisheries and Oceans Canada (DFO): An adaptive fisheries management approach

Landry, M. S.1

¹ Fisheries and Oceans Canada, 200 Kent Street, Ottawa, Ontario, K1A 0E6, Canada (Melissa.Landry@dfo-mpo.gc.ca)

The North Atlantic right whale (NARW) is listed as Endangered under the Canada's Species At Risk Act. Primary threats to the survival and recovery of this population in Canadian waters include fishing gear entanglement and vessel strike. The Department of Fisheries and Oceans Canada (DFO) implements adaptive fisheries management measures with the primary objective of entanglement prevention for NARW throughout its Canadian range. Changes to fisheries open and close dates, near real-time adaptive fisheries closure protocols and other regulations are used to meet this objective. DFO is also working with Indigenous partners, fish harvesters, non-government organizations and academia to develop a whalesafe fishing gear strategy. Advances in gear technology can be used to prevent marine mammal entanglements by removing line from the water, and to alleviate the intensity of an entanglement with gear that promotes animal selfrelease. Additionally, the Department addresses entanglement threats posed by abandoned, lost and discarded fishing gear through the Ghost Gear Program, including by supporting lost gear retrieval. The DFO also supports a network of expert marine mammal emergency responders through the Marine Mammal Response Program to respond to marine mammals in distress and conducts analyses of the origin of gear removed from disentangled NARW to inform future management approaches. Canada's approach is driven by innovation, informed by the feedback of partners and stakeholders, and evolves with new information to ensure entanglement risk to NARW is reduced as much as possible in Canada's commercial fisheries.

U.S. Army Corps of Engineers updates on conservation and protection measure implementation in the South Atlantic region

Lebow, K.¹, Bonine, N.², Shirey, A.³

¹Jacksonville District, U.S. Army Corps of Engineers, Jacksonville, Florida, 32207, USA (Kathryn.e.lebow@usace.army.mil) ²South Atlantic Division, U.S. Army Corps of Engineers, Atlanta, Georgia, 30303, USA (Nicole.m.bonine@usace.army.mil)
 ³Charleston District, U.S. Army Corps of Engineers, Charleston, South Carolina, 29403, USA (Alan.d.shirey@usace.army.mil)

The U.S. Army Corps of Engineers' (Corps) oversees maintenance dredging for navigation supporting America's vital ports, military readiness, recreation, and performs beach nourishment for coastal storm protection. These missions coincide with areas where NARW migrate – through the Carolinas – and calve each winter - in Georgia through Northeast Florida. The 2020 SARBO incorporated the Corps' and the BOEM NARW Conservation Plan (Plan) which significantly expanded protective measures, including aerial surveys. Surveys are coordinated with the NMFS to send alerts to mariners to reduce the likelihood of vessel strikes. Aerial surveys also collect further valuable data for NARW researchers, such as migration patterns and trends in calving grounds.

The Corps continues working towards fully implementing the 2020 SARBO and the Plan by updating environmental compliance documents to reflect the changes from the 1997 to 2020 SARBO. A few of the NEPA documents that included SARBO have resulted in litigation, slowing this process. However, the Corps remains committed to fully implementing the Plan once the updates are complete. The Corps has successfully used the Plan to fund aerial surveys during calving season and is pushing to move work outside of areas and times when calves are present to further reduce risk to NARWs.

The status of whales along the East Coast is currently threatened due to unknown causes and ongoing UMEs. The Corps is staying informed and involved in the news as it impacts the ongoing work along this vital path of commerce. The Corps is also involved in public outreach events across the Southeast coastline to increase the public's awareness of NARW occurrences and the status of the NARW population.

In this presentation, the Corps will present details on the 2022-2023 calving season aerial surveys completed as part of the Plan, outreach and education efforts, and our commitment to protection of the species.

Interannual and spatial heterogeneity of North Atlantic right whale diving behaviour presents challenges for estimating availability bias to aerial surveys, entanglement and collision risks in the Gulf of St. Lawrence

Lesage, V.¹, Harvey, V.¹, Ramp, C.², Andrews R.², Gosselin, J.-F.¹, Mosnier, A.¹, Labbé, A.³

¹ Maurice Lamontagne Institute, Fisheries and Oceans Canada, 850 Rte de la Mer, Mont-Joli, Quebec, Canada (veronique.lesage@dfo-mpo.gc.ca) ² Marine Ecology and Telemetry Research, 2468 Camp McKenzie Trail NW, Seabeck, Washington, USA

³National Headquarters, Fisheries and Oceans Canada, 200 Kent Street, Ottawa, Ontario, Canada

North Atlantic right whales (NARW) summer in the Gulf of St. Lawrence (GSL), where they are exposed to threats such as vessel collision and entanglement in fishing gear, and are regularly monitored for their abundance and distribution using aerial surveillance. Abundance estimates and risk assessment require adequate estimation of heterogeneity in diving behaviour, both temporally and spatially, in order to be reliable. In this study, we examined the interannual and spatial heterogeneity of NARW diving behaviour in the GSL using 26 satellite-linked time-depth/fastlocGPS Argos transmitters deployed in June-July (2022), July (2023), and August (2019). A state-space model applied to combined movement and dive data indicates a tendency for NARW to perform shallower dives while in transit, making them more prone to collision risk and more available for detection by survey platforms compared to when they are foraging. The data also reveals a high interannual variability in diving behaviour. In 2022, tagged whales displayed around-the-clock diving near the seabed and barely any surface active groups (SAGs). In contrast, tagged whales in 2019 remained near the surface (< 12 m) at night and dove near the seabed during the day, with SAGs regularly observed. In 2023, SAGs were detected and a diving pattern similar to 2019 observations prevailed for all but one individual, the latter spending almost the entirety of its time near the surface. The difference in diving patterns observed between years (and months), individuals, and behaviours emphasizes the challenges with capturing variability when estimating collision and entanglement risks, and when estimating the adjustments for animals unavailable to survey platforms (availability bias), which are required to obtain reliable estimates of abundance.

Diel patterns in the vertical distribution of North Atlantic right whale prey in the southwestern Gulf of St. Lawrence, Canada

Lonati, G. L.¹, Durette-Morin, D.², Baumgartner, M.³, Davies, K. T. A.¹

¹ University of New Brunswick Saint John, Saint John, New Brunswick, E2K 5E2, Canada (gina.lonati@unb.ca)
 ² Canadian Whale Institute, Welshpool, New Brunswick, E5E 1B6, Canada
 ³ Woods Hole Oceanographic Institution, Woods Hole, Massachusetts, 02543, USA

An ocean regime shift in the traditional foraging habitats of North Atlantic right whales (NARWs) has coincided with an increase in summertime NARW sightings in the southwestern Gulf of St. Lawrence (sGSL), Canada since 2010. NARWs typically feed in areas characterized by oceanographic processes that concentrate their small plankton prey enough to satisfy daily energetic demands. More research is currently needed to understand the fine-scale mechanisms that concentrate prey in the sGSL. The objective of this study is to characterize the preyfield of NARWs in specific areas of the sGSL where groups of whales aggregate. In 2019, 2021, and 2022, our team conducted daytime and nighttime oceanographic sampling within groups of NARWs (3 or more whales) in the sGSL. Stations included photo-identification and distance sampling (daytime only) as well as the deployment of oceanographic sensors and nets to estimate the abundance and vertical distribution of plankton relative to physical features of the water column and demographics of nearby NARWs. Preliminary results indicate that late-stage Calanus spp. were often concentrated most densely within 10 m of the seafloor during the daytime, likely because the shallow bathymetry of the sGSL acted as a barrier to the vertical migration of plankton. During the night, however, prey were more dispersed (and more available to our plankton sampling equipment) at shallower depths. Our results provide context for explaining the diel diving behavior of NARWs in the water column in the sGSL.

Modeling changes in vessel strike risk to North Atlantic right whales as a result of Canada's traffic management measures in the Gulf of St. Lawrence

Mayette, A.¹, Cole, A.K.¹, Jian-Javdan, S.¹, Brillant, S.W.^{1,2}

 ¹ Canadian Wildlife Federation, Halifax, Nova Scotia, B3H 4R2, Canada (alexandram@cwf-fcf.org)
 ² Department of Oceanography, Dalhousie University, Halifax, Nova Scotia, B3H 4R2, Canada

Vessel collisions are a major threat of mortality and injury to North Atlantic right whales (NARW). Since 2017, 16 vessel collisions with NARW have been reported, causing injuries and/or death. To mitigate the risk of vessel strikes, while ensuring safe navigable waters, the Government of Canada has implemented vessel traffic measures in the Gulf of St. Lawrence (GSL), including static, dynamic, and seasonal 10-knot speed limit zones, a restricted area, and a voluntary slow-down zone. We conducted a quantitative assessment of each annual vessel management scheme to evaluate the effectiveness of the marine traffic measures to protect NARW and to estimate the average risk reduction achieved. Risk considers the probability of encounter between NARW and vessels, and the probability of lethality if a collision were to occur. Using automatic information system (AIS) data, we compared the spatial distribution and density of vessels in the GSL in each year where vessel measures were established (2017-2022) to the average traffic before measures were implemented (2015-2016). This was combined with whale occurrence estimates to calculate probability of an encounter. The probability of a lethal collision was calculated using AIS data and a biophysical model that accounts for vessel size, shape, and speed, to simulate a collision with an average adult NARW (Kelley et al 2021). Preliminary results from 2015 to 2019 showed cargo vessels and tankers representing 57% of the average annual total number of transits in the study area (71% of unique vessels), fishing vessels 15% (11% of unique vessels), and ferries 11% (2% of unique vessels). The results of this study will provide a quantitative estimate of the efficiency of marine traffic management to protect NARW in the GSL as they are currently implemented and will help inform future management measures.

North Atlantic right whale distribution in Southern New England during the winter and spring of 2023

McKenna, K.¹, Ogilvie, A.², Duley, P.³, Hsu, S.¹, Cholewiak, D.³, Cole, T.³, Ganley, L.¹, Redfern, J.¹, O'Brien, O.¹

 ¹ Anderson Cabot Center for Ocean Life, New England Aquarium, 1 Central Wharf, Boston, Massachusetts, 02110, USA (Kmckenna@neaq.org)
 ² Integrated Statistics, 16 Sumner St, Woods Hole, Massachusetts, 02543, USA
 ³ NOAA Fisheries Northeast Fisheries Science Center, 166 Water Street, Woods Hole, Massachusetts, 02543, USA

Southern New England (SNE) is one of the few habitats where North Atlantic right whales (Eubalaena glacialis) have been documented yearround. Right whale presence has been recorded in SNE every season since 2017, with peak abundance occurring in the winter and spring. The New England Aquarium (NEAq) has conducted systematic aerial surveys in SNE since 2011 to collect baseline data on marine species, including right whales, in and around the waters currently being developed for offshore wind farms. The Northeast Fisheries Science Center (NEFSC) conducts surveys throughout Northeastern United States waters, and also targets right whale aggregations to maximize photographic capture of individual right whales for monitoring the population. Both teams survey in SNE, and primarily overlap south of Martha's Vineyard and Nantucket. High observed turnover of individual right whales between surveys in winter and spring 2023 prompted us to explore the dynamics of SNE right whale aggregations from January to May 2023. We used sightings from both survey teams, which totaled 495 photo-documented sightings of 201 individual right whales, or approximately 60% of the population. During the winter and spring, right whale aggregations shifted across three key areas: the Nantucket Shoals, south of Muskeget Channel, and north of Block Canyon, yet few individuals were seen in all three areas. Interestingly, the north of Block Canyon aggregation had a much higher adult:juvenile ratio than the other two areas. Our investigation showed that a large percentage of the right whale population visited SNE in early 2023, and that movements of both individuals and aggregations are dynamic. These findings support previous studies in SNE showing the importance of this habitat to right whales, particularly in the winter and spring, and underscore the need for increased monitoring and

protection in SNE especially as construction of commercial scale wind farms in the area begins.

North Atlantic right whale mortalities through Sept 2023

McLellan, W.A.¹, Costidis, A.M.², Harms, C.A.³, Pabst, D.A.¹, Rowlands, C.E.², Thayer, V.G.³

¹ University of North Carolina Wilmington

(mclellanw@uncw.edu)

² Virginia Aquarium & Marine Science Center

³North Carolina State University

Two north Atlantic right whales (Eubalaena glacialis) were investigated during the period since the last NARWC. The first case (VGT 449) was a perinate male, first sighted alive swimming inside of Beaufort Inlet, NC on 3 January 2023. The perinate was found dead at Morehead City State Pier on 7 January and was necropsied on 8 January. No evidence of human interaction was found, and the whale was shown to be only hours old at death. The second case (VAOS20231005, Eg# 3343) was an adult male found dead stranded inside of the Chesapeake Bay, VA late on 12 February, was assessed on 13 Feb and necropsied on 14 Feb. The whale showed no obvious evidence of external lesions but on necropsy had massive impact trauma across a large region of the vertebral column. Gross observations of trauma and histological samples collected from blubber, muscle and bone suggest the whale died soon after blunt impact/vessel strike. Additional information on this case is still pending NOAA Office of Law Enforcement investigation.

Distribution patterns of North Atlantic right whale aggregations in the Shediac Valley

Mesquita, A.F.C.¹, Cole, T.V.N.², Davies, K.T.A.¹

¹ The Davies Lab, University of New Brunswick, Saint John, New Brunswick, E2L 4L5, Canada (andrea.mesquita@unb.ca) ² Northeast Fisheries Science Center, National Marine Fisheries Service, National Oceanic and Atmospheric Administration, Woods Hole, Massachusetts, 02543, USA

Whale sightings data suggest that there is at least one non-random pattern in the distribution of North Atlantic Right Whale foraging groups within the Shediac Valley, where groups of whales periodically aggregate along the eastern slope. This is interesting because right whales often aggregate over sloped

boundaries in other habitats. We are analyzing four vears of sightings data collected by aerial and shipboard surveillance over summertime feeding months to search for spatial patterns in whale aggregations on an intra-habitat scale (10s of kilometers), focusing on the slope region. We are defining whale aggregations by the interval in which the observation platform breaks from the track to photograph individual whales within a group. We are characterizing the area, shape, and orientation of whale aggregations in relation to the Orpheline Trough. One of the challenges is accounting for bias introduced by variation in survey effort and nonsystematic track-line surveys. We expect to find along-isobath patterns of aggregations on the eastern slope of the Shediac Valley, in areas where bathymetry is deeper. Identifying spatial patterns of distribution may lead to hypotheses on the physical and biological oceanographic mechanisms that create favorable conditions for foraging right whales, such as dense and persistent concentrations of copepods. Characterizing these mechanisms and the intrahabitat variability in critical foraging grounds in the southern Gulf of St. Lawrence will be the next step in our study.

From wind to whales: Potential hydrodynamic impacts of offshore wind on Nantucket Shoals region ecosystems

Meyer-Gutbrod, E.¹, Hofmann, E.², Carpenter, J.³, Qin Jim Chen⁴, Kohut, J.⁵, Merrick, R.⁶, Nowacek, D.⁷, Oskvig, K.⁸, Raghukumar, K.⁹, Record, N.¹⁰

 ¹ School of the Earth, Ocean and Environment, University of South Carolina, Columbia, South Carolina, USA (emgutbrod@seoe.sc.edu)
 ² Department of Ocean and Earth Sciences, Old Dominion University, Norfolk, Virginia, USA
 ³ Institute for Coastal Ocean Dynamics, Helmholtz-Zentrum Hereon, Geesthacht, Germany
 ⁴ Civil and Environmental Engineering and Marine and Environmental Sciences, Northeastern University, Boston, Massachusetts, USA
 ⁵ Department of Marine and Coastal Sciences, Rutgers University, New Brunswick, New Jersey, USA
 ⁶ National Oceanic and Atmospheric Administration (NOAA) Fisheries, Silver Spring, Maryland, USA

(NOAA) Fisheries, Silver Spring, Maryland, USA ⁷Nicholas School of the Environment and Pratt School of Engineering, Duke University, Durham, North Carolina, USA

⁸ Ocean Studies Board, National Academies of Sciences, Engineering, and Medicine, Washington D.C., USA

⁹ Integral Consulting Inc., Seattle, Washington, USA ¹⁰ Bigelow Laboratory for Ocean Sciences, East Boothbay, Maine, USA

Offshore wind is in the early stages of implementation in the US, with only two offshore wind farms in operation - one offshore Virginia and one offshore Rhode Island. However, plans exist to build additional offshore wind farms on the East coast and construction has begun at lease sites in the Nantucket Shoals Region. Part of the permitting process required to install and operate offshore wind farms includes assessing any potential ecosystem impacts; regulated by the Bureau of Ocean Energy Management. One challenge is to understand how the oceanography might be altered by the presence of offshore wind farms. An offshore wind turbine can alter flow by interrupting wind-driven circulation processes and by causing wake effect-induced turbulence in the water column surrounding the pile. These hydrodynamic changes may potentially affect the ecosystem, from phytoplankton to marine mammals. This presentation details findings from a National Academy of Sciences committee on how offshore fixed-bottom wind turbine generators in the Nantucket Shoals Region may alter physical processes such as seasonal stratification, tidal fronts, waves, and currents on local to regional scales, which in turn may impact zooplankton supply, abundance, and aggregation. North Atlantic right whales (Eubalaena glacialis) have been observed foraging on zooplankton in the Nantucket Shoals Region yearround, and hydrodynamic impacts of turbines may affect their foraging patterns and success. Given the uncertainty in the effects of wind energy operations on right whale prey availability, and thus right whale behavior, distribution and demography, the approach to mitigate negative impacts on this critically endangered species should be broad and accompanied by robust monitoring efforts. Improved understanding of foraging dynamics in this first large-scale wind energy site will provide critical information for planning future wind energy development to avoid large-scale population impacts.

Habitat use of North Atlantic right whales in traditional lobster fishing grounds: Insights from a five-year fishermen-led data collection program

Morissette, L.G.^{1,2}, Côté, J.³, Feunteun A.⁴, de Montgolfier, B.^{4,2}, Clouthier, O.³

¹M – Expertise Marine, Sainte-Luce, Québec, GOK 1P0, Canada (lyne@m-expertisemarine.com) ²Institut des sciences de la mer de Rimouski – Université du Québec à Rimouski (UQAR-ISMER), Rimouski, Québec, G5L 3A1, Canada ³ Regroupement des pêcheurs professionnels du sud de la Gaspésie, Chandler, Québec, G0C 1K0, Canada ⁴ Aquasearch, 15 lot. Les Coteaux Ouest, 97228

* Aquasearch, 15 lot. Les Coteaux Ouest, 9/228 Sainte-Luce, Martinique, Canada

The North Atlantic Right Whale (NARW) is an endangered species facing critical conservation challenges, particularly in the context of its potential interaction with human activities, such as fishing. In response to the urgent need for comprehensive data to inform conservation efforts, a pioneering five-year data collection program was established, led by lobster fishermen operating in these coastal areas. This presentation highlights the key findings and insights obtained from this unique collaboration between scientists and fishermen, aimed at assessing the habitat use of NARWs in traditional lobster fishing grounds. The program's design prioritized the active engagement of fishermen, capitalizing on their local knowledge and expertise to collect essential data on NARW sightings, behavior, and distribution patterns. This survey in Baie des Chaleurs was conducted each summer from 2019 to 2023, in depths of less than 20 fathoms, where all the fishing effort for lobster is happening. For each transect, information was collected on environmental and weather conditions, marine mammal and seabird species diversity and location, and human activities (presence of boats, their activities, speed, etc). Leveraging their unique vantage points and familiarity with the area, fishermen served as crucial collaborators, gathering data through standardized protocols. We are presenting results on the spatial and temporal distribution of NARWs in relation with fishing grounds, shedding light on the actual interplay between their movements and the lobster fishing. It also provides an opportunity to better understand the coexistence challenges for endangered species and harvesters, and solutions to these. By integrating the perspectives and expertise of local stakeholders with rigorous scientific methodologies, this collaborative program yields an innovative and robust dataset that significantly contributes to our understanding of NARW habitat use dynamics. emphasizes the importance of such cooperative efforts in advancing marine conservation strategies, and highlight the immense potential of fisherman-led initiatives in augmenting scientific research and marine conservation.

Explaining the spatial and temporal distribution of right whales in the Gulf of St. Lawrence: A modelling approach

Mosnier, A.¹, Harvey, V.¹, Gosselin, J.F.¹, Lesage, V.¹, Plourde, S.¹

¹ Maurice Lamontagne Institute, Fisheries and Oceans Canada, Mont-Joli, Quebec, Canada, (arnaud.mosnier@dfo-mpo.gc.ca)

The Gulf of St. Lawrence (GSL) is an important feeding ground for several whale species, including North Atlantic right whales (NARW). In recent years, more than half of this population has been observed in this area from spring to fall, where risks of entanglement in fishing gear and vessel collision are considered high. For mitigation measures to be effective, there needed to be an in-depth knowledge of the spatial and temporal distribution of NARW, including seasonal and interannual variability. Currently, the factors leading to the observed variability in NARW distribution within the GSL are not fully understood. This study examines the physical and biological oceanographic factors driving NARW distribution using habitat modeling and NARW observations collected during systematic line-transect aerial surveys conducted between 2017 and 2022 in the Estuary and GSL. Results from a model based on physical oceanographic parameters alone indicate that seafloor depth and topography, sea surface temperature, and the occurrence of fronts are good predictors of NARW occurrence; the addition of other variables, such as copepod abundance and NARW dive parameters, are likely to further improve our ability to predict the spatial and temporal distribution of this highly endangered species.

Recommended lanes for North Atlantic right whale conservation: An assessment of design and mariner cooperation

Neyman, L.¹, Crum, N.¹, Patterson, E.², Good, C.², Adams, J.²

 ¹ Fish and Wildlife Research Institute, Florida Fish and Wildlife Conservation Commission, St. Petersburg, Florida, 33701, USA (lisa.neyman@myfwc.com)
 ² Office of Protected Resources, National Marine Fisheries Service, National Oceanic and Atmospheric Administration, Silver Spring, Maryland, 20910, USA

Vessel routing measures are one of many tools available to managers to minimize vessel strike risk

to North Atlantic right whales. NOAA established the voluntary recommended lanes in the Cape Cod Bay. MA and Southeast US Seasonal Management Areas (SMAs) in 2006 for this purpose. Routing measures, including the recommended lanes, can be effective conservation tools when they reduce the cooccurrence of whales and vessels and when mariners cooperate with them. Therefore, it is important to understand both aspects of the lanes to determine their usefulness in vessel strike reduction efforts. When the recommended lanes were designed, a limited number of candidate routes were considered based, in part, on how the routes overlapped with right whale density. However, by considering only a limited number of routes, alternatives that could have further reduced risk may have been overlooked. Furthermore, little is known about how well mariners cooperate with the recommended lanes. To evaluate the design of the recommended lanes, we used the kleast cost path (KLCP) algorithm to find all alternative lanes that could reduce vessel strike risk and vessel transit time as compared to the existing recommended lanes. To assess mariner cooperation with the recommended lanes, we analyzed Automatic Identification System (AIS) data collected from 2017 through 2019. We will present a comparison of the existing and alternative lanes identified with the KLCP algorithm. Additionally, we will present results describing how mariner cooperation with the recommended lanes varied across SMAs, vessel types, routes traveled, and time of year. Minimizing vessel strike risk to right whales is essential to the conservation of the species. Recommended lanes can be a valuable tool to reduce this risk, and to be effective, their design should account for right whale density patterns and expected mariner cooperation.

Aerial line-transect survey efforts for North Atlantic right whales in eastern Canada from 2017 to 2022 – data exploration

Ollier, A.¹, Gosselin, J.F.¹, Harvey, V.¹, Sauvé, C.¹, Bédard, S.¹, St-Pierre, A. P.¹, Lawson, J. W.², Goulet, P. J.², Davis-Marsh, A.²

¹Maurice Lamontange Institute, Department of Fisheries and Oceans Canada, Mont-Joli, Quebec, G5H 3Z4, Canada (angelique.ollier@dfo-mpo.gc.ca) ² Northwest Atlantic Fisheries Centre, Department of Fisheries and Oceans Canada, St. John's, Newfoundland, A1C 5X1, Canada

Since 2017, the Department of Fisheries and Oceans (DFO) Canada has been conducting systematic line-transect aerial surveys to monitor the abundance and

the distribution of the North Atlantic right whales (NARW) in eastern Canada. Following the report of twelve carcasses, systematic surveys were conducted in August and September 2017 over fifteen zones where high densities of Calanus had been detected on DFO scientific missions in the previous decade to complete the coverage of the Shediac Valley, in the southern Gulf of St Lawrence (sGSL) that was provided by the NOAA. Wider systematic aerial survey were initiated in April 2018 to provide seasonal monitoring of areas where NARW had been detected in previous years, particularly the sGSL, and provided extended coverage of Canadian waters in late summer. From August 2017 to November 2022 cumulative survey hours reached a total of 6,692 h 58 mins with up to three aircraft simultaneously flying for up to seven months a year, for an average of 1,115 h 29 mins \pm 466 h 44 mins per year. A total of 614,345 km were surveyed over 20 different strata and 1,285 NARW groups were detected. Between 5 and 11 passes of surveys were completed in the sGSL per year and most of the NARW detected (1,215) were from this area. Each year, the first sighting of NARW from aerial survey in the GSL was between April 25th and May 13th, while the last sighting occurred between October 28th and November 14th. NARW sightings with associated systematic survey effort represent an ideal source of data for habitat modelling that will be used to increase our understanding of whale distribution across the sGSL and to improve and measure the efficiency of management measures for fisheries or shipping.

Co-occurrence of North Atlantic right whales and vessel traffic in emerging and existing habitats

O'Regan, E.¹, Sefah-Twerefour, A. A.², Meyer-Gutbrod, E.²

¹Cummings School of Veterinary Medicine at Tufts University, Grafton, Massachusetts, 01536, USA (eorega02@tufts.edu) ²School of the Earth, Ocean and Environment,

University of South Carolina, Columbia, South Carolina, 29208, USA

While vessel strikes are a prominent threat to the critically endangered North Atlantic right whale (*Eubalaena glacialis*), changes in the species' distribution increase the challenge of assessing the risk of vessel strikes. By comparing the density of whale sightings with vessel traffic patterns, this study assesses the risks posed to North Atlantic right whales by vessels. The co-occurrence of Automatic

Identification System (AIS) vessel traffic data and right whale sightings was evaluated in 2019 to compare the relative risk of vessel strikes across time and space. AIS vessel traffic data from fishing vessels were used as a proxy for entanglement risk. Risk was assessed year-round throughout right whale North Atlantic foraging habitats and during the winter months in the Southeast US calving ground. High-risk areas were identified when right whales and vessels were present at high densities, as defined by their respective classification schemes. Risk maps indicate where anthropogenic stressors, including vessel strikes, vessel noise, and entanglement in fishing gear, potentially impact right whales. Throughout known right whale habitats, high levels of vessel traffic persisted year-round, with fishing effort peaking from late spring to late summer. On average, vessel strike risk was highest in the Cape Cod Bay, Massachusetts Bay, and the emerging Southern New England habitats. In the Southeast US, vessel strike risk occurred throughout the calving ground from November to March, but risk was elevated during the earlier portion of the calving season. Right whale sightings were sparse in the Mid-Atlantic region, but right whales utilize this area as a migration corridor, so vessel densities were examined during peak migration periods. By mapping the cooccurrence of vessel traffic and right whales, this analysis identifies critical areas for mitigating the risk of vessel strikes in emerging and existing right whale habitats.

Where the whales go for spring break: Recent North Atlantic right whale observations near the shelf break south of New England and potential oceanographic drivers behind these distributions

Orphanides, C. D.¹, Cole, T.², Conger, L.², Duley, P.², Gangopadhyay, A.³, Gawarkiewicz, G. G.⁴, Hyde, K.⁵, Jensen, G. G.³, Katz, J.⁵, Oglivie, A.², Salois, S.⁵, Walsh, H.⁵

 ¹ Northeast Fisheries Science Center, NOAA Fisheries, Narragansett, Rhode Island, 02882, USA (chris.orphanides@noaa.gov)
 ² Northeast Fisheries Science Center, NOAA Fisheries, Wood Hole, Massachusetts, 02543, USA
 ³School for Marine Science & Technology, University of Massachusetts Dartmouth, Dartmouth, Massachusetts, 02747, USA
 ⁴ Woods Hole Oceanographic Institution, Woods Hole, Massachusetts, 02543, USA
 ⁵ Northeast Fisheries Science Center, NOAA Fisheries, Narragansett, Rhode Island, 02882, USA

North Atlantic right whale distributions have shifted from many traditional foraging grounds, and even during periods with known primary foraging locations, much of the population's location goes unaccounted for at any particular point in time. In May of 2023, the U.S. Coast Guard reported right whale sightings near the continental shelf break. NEFSC surveys responded to this initial sighting report and observed approximately 70 individual right whales in the area. A multi-institutional collaboration then helped guide surveys returning to the area after poor weather to find additional whales. These recent sightings suggest that this area may provide an additional important foraging habitat, in part driven by recent changes to climate and oceanographic patterns. We hypothesize that the northward shift in the Gulf Stream and an increase in the number of warm core rings interacting with the shelf break may be creating conditions that concentrate zooplankton prey. When a warm core ring interacts with the continental slope, it can pull streamers of continental shelf water to the Slope Sea. These rings may be pulling streamers of water off the shelf, concentrating prey near the northeastern edge of warm core rings, while at the same time interacting with upwelling driven by the shelf break jet and creating areas of high biological productivity. We discuss the patterns of sightings from recent years and how they relate to the changes in oceanography over the continental shelf and slope.

Genome-wide patterns of mutation load indicate genetic purging through inbreeding in the endangered North Atlantic right whale

Orton, R.W.¹, Crossman, C.A.¹, Frasier, T.R.¹

¹Department of Biology, Saint Mary's University, Halifax, Nova Scotia, B3J 2E7, Canada (Richard.orton@smu.ca)

One of the chief consequences of small population size is the rapid accumulation of deleterious genetic variation that reduces fitness (mutation load). Mutation load particularly imperils small and inbred populations because inbreeding causes the inevitable expression of recessive deleterious variation through increased homozygosity. However, inbreeding can also expose recessive genetic variation to natural selection that purges deleterious mutations from populations. In turn, the genetic purging of deleterious variation allows some populations to persist despite small size. Here, we use whole genome resequencing data to quantify and characterize genome-wide patterns of inbreeding and

mutation load in the endangered North Atlantic right whale (Eubalaena glacialis [NARW]). Due to differences in genetic architecture, we assess inbreeding and mutation load independently for the autosomes and X chromosome. We also quantify inbreeding and mutation load in the southern right whale (E. australis) and the eastern Arctic bowhead whale (*Balaena mysticetus*) for comparison. Unlike the NARW, these populations show signs of recovery following commercial whaling that ended in the 1980s. Our data reflect evidence of genetic purging in the NARW despite increased inbreeding and mutation load compared to both southern right and bowhead whales. Notably, signals of genetic purging appear to be amplified for the X chromosome relative to the autosomes, which could indicate a reduced mutation burden placed on females. We have therefore also leveraged differences in genomic characteristics between NARW females with high and low reproductive success in order to identify genetic mutations putatively linked to reduced fecundity. The results of this study suggest that the "genetic health" of the NARW may improve over time, highlighting the importance of reducing mortality from anthropogenic sources.

Using synthetic NARW upcalls and deep artificial neural networks for acoustic detection

Padovese, B.¹, Frazao, F.¹, Kirsebom, O. S.², Gehrmann, R.¹, Matwin, S.¹

 ¹ Faculty of Computer Science, Dalhousie University, Halifax, Nova Scotia, B3H 1W5, Canada (fsfrazao@dal.ca)
 ² Open Ocean Robotics, Victoria, British Columbia, V8V 1P8, Canada

Passive Acoustic Monitoring (PAM) has emerged as an important tool in monitoring North Atlantic right whales (NARW). However, analyzing the vast quantities of acoustic data collected through passive monitoring poses significant challenges. Deep Artificial Neural Networks (DANNs) are effective algorithms for automated detection and classification software. However, training these networks requires vast amounts of annotated data, which can be difficult to produce. We explore the use of synthetic data mimicking to drastically reduce the amount of data necessary to train DANNs capable of detecting the NARW upcall. To generate realistic upcalls, we first created signals with a modulated sine function and used acoustic propagation modeling to transmit the synthetic signals through a virtual underwater

environment. Then, to enhance the realism of these synthetic upcalls, they were embedded into real environmental background samples extracted from recordings. In this way, we can simulate various underwater conditions. For comparison, we trained a DANN only on synthetic data and contrasted it with a DANN trained only on recordings collected in the Emerald Basin, off the coast of Nova Scotia, which contained real NARW upcalls. The synthetic dataset yielded inferior but similar performance (60% of upcalls were found with 6 false detections per hour) to the real data (70% with 5 false detections per hour). When adding 30% of the real calls to the synthetic dataset, 75% of upcalls were retrieved with 5 false detections per hour. This method allows researchers to tailor the dataset to various environments, with different sources of transient sounds/noise, geological features, ambient sounds, and hardware-induced system self-noise, producing detectors and classifiers that are better adjusted to target soundscapes even when annotated data is lacking. Finally, we present free and open-source tools that researchers can use to create and adapt similar detectors and classifiers with little to no coding.

Autumn acoustic behavior of right whales in Southern New England

Parks, S. E.¹, Zeh, J. M.¹, Cusano, D. A.¹, Shorter, K. A.², Foley, H.³, Conger, L.³, Cholewiak, D. M.³

 ¹Biology Department, Syracuse University, Syracuse, New York, 13244, USA (sparks@syr.edu)
 ² Department of Mechanical Engineering, University of Michigan, Ann Arbor, Michigan, 48109, USA
 ³ NOAA Northeast Fisheries Science Center, Woods Hole, Massachusetts, 02543, USA

Conservation efforts for North Atlantic right whales include extensive passive acoustic monitoring (PAM) to detect right whale sounds to determine when they are present in a given area. PAM for right whales often focuses on a single stereotyped call type, the upcall, a call produced by both sexes and all age classes. Right whale acoustic behavior varies across age/sex classes, habitats and seasons, therefore focused studies of acoustic behavior are needed to aid in interpretation of PAM recordings across their range. Recent habitat shifts have resulted in data deficiencies regarding right whale acoustic behavior in previously unstudied regions during certain times of the year. In this study, archival acoustic biologging tags were attached via suction cups to North Atlantic right whales in October 2021 in Southern New

England waters south of the island of Nantucket. A total of 38 hours of tag data were collected from eight individuals. A range of behaviors were observed in the habitat, including visual observations of travel and social behavior and tag sensor data indications of feeding at or near the seafloor. Call rates of individual whales were extremely low during periods of presumed foraging, with higher call rates detected during periods of travel and social activity. Assessment of all right whale call types, produced by both the tagged whale and others in the immediate vicinity recorded on the tag, suggest that passive acoustic monitoring for right whale presence in this habitat will be improved by expanding the call types used for detection to include gunshot and more variable tonal calls that are produced during social behaviors.

North Atlantic right whale injuries: Monitoring and determinations

Pettis, H.M.¹; Henry, A.G.²

¹Anderson Cabot Center for Ocean Life at the New England Aquarium, Central Wharf, Boston, MA 02110 (*hpettis@neaq.org*) ² Northeast Fisheries Science Center, 166 Water Street, Woods Hole, MA 02543 (*allison.henry@noaa.gov*)

In 2013, the New England Aquarium (NEAq), in collaboration with survey teams in the U.S. and Canada, developed a process for near-real time identification and monitoring of injured right whales, including those with injuries from entanglement, vessel strike, or unknown origins. Assessments of injuries and their impacts on health are integrated into the Anthropogenic Events Database curated at NEAq and shared with the National Marine Fisheries Service (NMFS) to inform annual stock assessment estimates of human caused mortality and serious injury. Additionally, beginning in 2022, injury case assessments are also shared with the NMFS Unusual Mortality Event Team for morbidity assessments.

Since December 2022 18 new right whale anthropogenic injury cases for 17 whales were added to the Right Whale Injury Monitoring list in support of annual National Marine Fisheries serious injury determinations. Additions included five whales carrying gear (#4904, #3812, #1218, #4545, and #4042). One of these whales, #4545, had two separate gear entanglements. Ten whales were detected with new entanglement wounds but were not carrying gear (#2642, #2930, #3390, #4040, #4080, #4446, #4510, #4605, 2021Calfof3860, and

2022Calfof4180), one new vessel strike was detected (2022Calfof3220), and one whale had an injury associated with a tagging event (#5046). Of the 17 whales reported above, three were determined to be in declining condition coinciding with their injuries, 10 require additional assessments for evaluation of impact, and four did not show visual indication of compromised health related to injury. All new injury monitoring data were integrated into the Anthropogenic Events database curated at the New England Aquarium.

Preliminary serious injury determinations were made for the 17 whales above. As defined under NMFS national process for distinguishing serious from nonserious injury, #4904, #1218, #4545, and #2930 were determined to have serious injuries and ten whales were determined to have non-serious. The remaining three whales did not meet the criteria of inclusion in the serious injury determination process. When assigning numerical values to these injuries to compare to PBR (0.7), the total is 4 seriously injured whales to date. These determinations are subject to change. Official determinations will be published in the annual Stock Assessment and Serious Injury reports.

In addition to new injury cases evaluated above for serious injury determinations, an additional 18 whales had new injuries detected in 2023 that were evaluated and shared with the North Atlantic Right Whale Unusual Mortality Event team for morbidity assessment. These cases are currently under review and any whales that meet criteria for UME morbidity inclusion will be added to the Anthropogenic Events Database.

Estimating the effects of multiple stressors on the health, survival, and reproduction of North Atlantic right whales

Pirotta, E.¹, Tyack, P.L.², Durban, J.W.³, Fearnbach, H.⁴, Hamilton, P.K.⁵, Harris, C.M.¹, Hewitt, J.⁶, Knowlton, A.R.⁵, Kraus, S.D.⁵, Meyer-Gutbrod, E.⁷, Miller, C.A.⁸, Moore, M.J.⁹, Pettis, H.M.⁵, Photopoulou, T.¹, Rolland, R.M.⁵, Schick, R.S.¹⁰, Thomas, L.¹

 ¹ Centre for Research into Ecological and Environmental Modelling, University of St Andrews, St Andrews, UK (ep343@s-andrews.ac.uk)
 ² School of Biology, Scottish Oceans Institute, University of St Andrews, St Andrews, UK
 ³ Southall Environmental Associates, Inc., 9099 Soquel Dr., Aptos, California, 95003, USA ⁴ SR3, SeaLife Response, Rehabilitation and Research, Seattle, Washington, USA ⁵Anderson Cabot Center for Ocean Life, New England Aquarium, Boston, Massachusetts, USA ⁶Department of Statistical Science. Duke University. Durham, North Carolina, USA ⁷School of Earth, Ocean and Environment, University of South Carolina, Columbia, South Carolina. USA ⁸ Marine Chemistry & Geochemistry Department, Woods Hole Oceanographic Institution, Woods Hole, Massachusetts, USA ⁹Biology Department, Woods Hole Oceanographic Institution. Woods Hole. Massachusetts. USA ¹⁰ Marine Geospatial Ecology Lab, Nicholas School of the Environment, Duke University, Durham, North Carolina, USA

Quantifying the cumulative effects of stressors on individuals and populations can inform the development of effective management and conservation strategies. We developed a Bayesian state-space model to evaluate the effects of multiple stressors on individual survival and reproduction. In the model, stressor effects on vital rates are mediated by changes in underlying health, allowing for the comparison of effect sizes while accounting for intrinsic factors that might affect an individual's vulnerability and resilience. We applied the model to the 50-year dataset of sightings, calving events, and stressor exposure of North Atlantic right whales (Eubalaena glacialis). The viability of this population is threatened by a complex set of stressors, including vessel strikes, entanglement in fishing gear and fluctuating prey availability. We estimated that both blunt and deep vessel strike injuries, as well as severe entanglement injuries, had the largest effect on the health of exposed individuals, reinforcing the urgent need for mitigation measures. Prey abundance had a smaller, but protracted effect on health across individuals, and estimated long-term trends in survival and reproduction followed the trend of the prey index, highlighting that long-term ecosystem-based management strategies are also required to protect this species. Building on this approach, we included a process model for individual length, informed by photogrammetry data, and investigated its effect on female calving probability. The results indicate that decreasing length over the study period accounts for a large portion of the decline in female calving probability. We are currently working on incorporating spatial structure to account for the heterogeneous distribution of stressors across the species' range, and on the assessment of stressor interactions.

An active learning pipeline for identifying whales in satellite imagery at scale

Robinson, C.¹; Dodhia, R.¹; Lavista Ferres, J. M.¹; Goetz, K.²; Khan, C.³

 ¹Microsoft AI for Good Research Lab, Redmond, Washington, 98052, USA (caleb.robinson@microsoft.com)
 ²Marine Mammal Laboratory, Alaska Fisheries Science Center, National Marine Fisheries Service, NOAA, Seattle, Washington, 98115, USA
 ³Northeast Fisheries Science Center, National Marine Fisheries Service, NOAA, Woods Hole, Massachusetts, 02543, USA

Knowledge of the distribution of whales is increasingly important for the development of the blue economy, as well as meeting NOAA's statutory requirements under the Marine Mammal Protection Act and Endangered Species Acts. In addition, climate change is shifting marine mammal distribution and therefore increasing the need for more real time understanding of species distribution. In the western Atlantic, much of this concern focuses on the endangered North Atlantic right whale, which has been experiencing a population decline for over 10 years and has only an estimated 368 individuals remaining. In the Pacific, the endangered Cook Inlet beluga population is estimated at 279 individuals (95% probability interval 250 to 317) and is experiencing a ~2.3% decline in abundance per year. There is increasing demand to track these species at finer spatial and temporal resolution to inform the application of protective measures legally mandated under the Marine Mammal Protection Act.

Commercial satellites capture images of the Earth's surface at a spatial resolution of 30cm per pixel, and previous work has shown that this is sufficient for identifying and classifying multiple species of whales in clear conditions at relatively small scales (i.e. over 100s of square kilometers for a single point in time). In this work we investigate the technical problems around scaling the identification and classification of whales across many scenes and under a variety of image conditions. Specifically, we develop a humanin-the-loop (active learning) pipeline that automatically identifies parts of satellite imagery may contain a whale and delivers these image patches to expert annotators for review. We show how this approach reduces the time taken to analyze 730 square kilometers of imagery over Cape Cod Bay from approximately 24 hours of annotation time to 20 minutes.

Incorporating prey information into North Atlantic right whale density surface models used in decision support

Ross, C. H.^{1,2}, Roberts, J. J.³, Pendleton, D. E.⁴, Stamieszkin, K.¹, Brady, D. C.², Record, N. R.¹

¹Bigelow Laboratory for Ocean Sciences, East Boothbay, Maine, 04544, USA (cross@bigelow.org) ²Darling Marine Center, University of Maine, School of Marine Sciences, Walpole, Maine, 04573, USA ³Marine Geospatial Ecology Lab, Duke University, Durham, North Carolina, 27708, USA ⁴Integrated Statistics, Woods Hole, Massachusetts, 02543, USA

Predictions of North Atlantic right whale distributions are an increasingly important tool used in policy and management decisions for this critically endangered species. Incorporating prey distributions and characteristics into right whale density surface models (DSMs) has the potential to improve predicted whale distributions, and therefore the resulting policy decisions. Currently, right whale DSMs used in decision support are partitioned regionally and seasonally to best capture whale distributions. Ideally, spatial and temporal information pertinent to resolving the fine-scale patterns in whale prevalence could be provided by a unifying set of model covariates. To explore this, we tested different possibilities for parameterizing primary and secondary production to represent prev within the right whale DSM. We then assessed the information provided by each primary and secondary production covariate and determined which covariates reduced model uncertainty the most regionally, seasonally, and across the whole domain. We found that a secondary production covariate representing high density Calanus finmarchicus aggregations reduced uncertainty the most for the full-domain model, followed by modeled net primary productivity covariates. As a component of our validation process, we used a retrospective forecasting approach to determine how well the inclusion of primary or secondary production would have predicted the 2010 regime shift in the Gulf of Maine.

A management-focused population viability analysis for North Atlantic right whales

Runge, M.C.¹, Linden, D.W.^{2,3}, Hostetler, J.A.^{1,4,5}, Borggaard, D.L.⁶, Garrison, L.P.⁷, Knowlton, A.R.⁸, Lesage, V.⁹, Williams, R.¹⁰, Pace, III, R.M.³

¹U.S. Geological Survey, Eastern Ecological Science *Center, Laurel, Maryland, USA (mrunge@usgs.gov)* ²NOAA National Marine Fisheries Service, Greater Atlantic Region, Analysis and Program Support Division, Gloucester, Massachusetts, USA ³NOAA National Marine Fisheries Service, Northeast Fisheries Science Center, Woods Hole, Massachusetts, USA ⁴ Florida Fish and Wildlife Conservation Commission, Fish and Wildlife Research Institute, St. Petersburg, Florida, USA ⁵ U.S. Fish and Wildlife Service, Division of Migratory Bird Management, Laurel, Maryland, USA ⁶NOAA National Marine Fisheries Service, Greater Atlantic Region, Protected Resources Division, Gloucester, Massachusetts, USA ⁷NOAA National Marine Fisheries Service, Southeast Fisheries Science Center, Miami, Florida, USA ⁸Anderson Cabot Center for Ocean Life, New England Aquarium, Central Wharf, Boston, Massachusetts, USA ⁹ Fisheries and Oceans Canada, Maurice

Lamontagne Institute, Mont-Joli, Quebec, Canada ¹⁰ Oceans Initiative, Seattle, Washington, USA and Alert Bay, British Columbia, Canada

The North Atlantic right whale (Eubalaena glacialis) is among the most endangered whale species in the world and has been in decline since 2010. Considerable effort is directed toward its recovery by striving to remove threats. In this report, we describe the development of a population viability analysis for right whales that is designed to assess the current status, evaluate the contributions of various threats, and explore the management interventions needed to achieve recovery. The individual-based model that underlies this analysis accounts for age- and stagespecific survival and reproductive rates, the effects of severe injury from entanglement or vessel strike, and future changes in prey availability and accessibility. Several new or updated empirical analyses supplied parameter estimates; and parametric uncertainty was carefully incorporated into the model results.

This model and the results it produced are meant to represent an assessment of the current status of North Atlantic right whales, using the best available scientific and commercial data, and state-of-the-art analytical tools. Our knowledge of the future of the right whale population, however, has limitations. We have endeavored to fully incorporate uncertainty into this model, but there are many areas for continued improvement. We view this model as a living tool that can be improved, adapted, and extended as new data, new methods, and new questions arise.

An international collaboration to produce transboundary models of occurrence and absolute density of North Atlantic right whales

Schick, R.S.¹, Labbé, A.², Patterson, E.M.³

 ¹ Nicholas School of the Environment, Duke University, Durham, North Carolina, 27708, USA (rss10@duke.edu)
 ² Fisheries and Oceans Canada, National Headquarters, 200 Kent Street, Ottawa, Ontario, Canada
 ³ Office of Protected Resources, National Marine Fisheries Service, National Oceanic and Atmospheric Administration, 1315 East-West Highway, Silver Spring, Maryland, 20910, USA

As the climate changes, North Atlantic right whales (NARW) are shifting their habitat use patterns within U.S. and Canadian waters. Understanding where NARW are distributed throughout their habitat is a critical and difficult transboundary conservation problem. To address this challenge, scientists from Duke University, Fisheries and Oceans Canada (DFO), the U.S. National Marine Fisheries Service, and a variety of other organizations met in Montréal, Québec in December 2022 to discuss a potential collaboration to develop transboundary models for North Atlantic right whales.

With support from the US Navy, NOAA and many other partners, scientists from Duke have created a NARW density model for U.S. waters, using aerial and shipboard surveys contributed by U.S.-based collaborators. Using data collected in Canadian waters over the past five years, DFO is currently developing an occurrence model for NARW in Canadian waters. Neither country's models can account for the entire population, making it difficult to evaluate model performance or confidently estimate how many whales are in each country at a given time of year. A transboundary model that spans the entire North American range of the species is needed, yet scientists in each country have used different analytical techniques. Simply merging predictions is insufficient.

The Montreal meeting resulted in agreement to form a transboundary collaboration and the establishment of a steering committee tasked with coordinating the development of two transboundary models, one using the U.S. density modeling methods and one using the Canadian probability of occurrence modeling methods. Over the course of the next 18 months, the organizations will work collaboratively on data sharing and modeling method development. The resulting methods will help refine our knowledge of NARW habitat use, and offer updated scientific information to resource managers, on both sides of the border, to inform management efforts.

Assessing North Atlantic right whale abundance: A novel data fusion

Schliep, E.¹, Gelfand, A.², Clark, C.³, Mayo, C.⁴, McKenna, B.⁴, Parks, S.⁵, Yack, T.⁶, Schick, R.⁶,

 ¹ Department of Statistics, North Carolina State University, Raleigh, North Carolina, 27695, USA (emschliep@ncsu.edu)
 ² Department of Statistics, Duke University, Durham, North Carolina, 27708, USA
 ³ K. Lisa Yang Center for Conservation Bioacoustics, Cornell University, Ithaca, New York, 14850, USA
 ⁴ Center for Coastal Studies, Provincetown, Massachusetts, 02657, USA
 ⁵ Department of Biology, Syracuse University, Syracuse, New York, 13244, USA
 ⁶ Nicholas School of the Environment, Duke University, Durham, North Carolina, 27708, USA

Monitoring marine mammal abundances and distributions can enable assessment of factors influencing individuals and populations, but such assessments are difficult to achieve using a single observation modality. Myriad data collection methods exist, yet relatively few statistical methods take advantage of multiple spatial modalities simultaneously. Each method of observation has its own strengths and weaknesses, and fusing more of these data sources together represents an opportunity to improve our inference on abundance.

This study is focused on North Atlantic right whales (NARW) in Cape Cod Bay where aerial survey and passive acoustic data were collected during the 2005-2018 winter-spring seasons. Each survey method provides only a partial evaluation of whale abundance and distribution in the Bay, but the combination of data via the two modalities offers the opportunity to better quantify abundance and distribution and their levels of uncertainty.

We present a novel approach referred to as "thinned point pattern data fusion." We apply this approach to demonstrate consequentially improved inference regarding NARW abundance and distribution using a combination of visual and acoustic data compared with data from a single modality. Our approach adopts an unknown true intensity which generates a realization of all right whale locations along with two partially observed data sources informing about this realization. We demonstrate model performance through simulation and by using aerial and acoustic data collected in April 2009. Via simulation, we can show that using the two types of data affords us better estimates of both abundance and uncertainty. With actual data, we show how the latent intensity and daily estimates of abundance change across days. Our method takes advantage from the combination of the existing data sources for NARW, and should better reveal their distribution and abundance both within Cape Cod Bay and elsewhere throughout their range.

An analysis of North Atlantic right whale/human interactions in the Southeast US calving grounds relative to the northern foraging grounds

Sefah-Twerefour, A. A.¹, Knowlton, A. R.², Meyer-Gutbrod, E. L.¹

¹School of the Earth, Ocean and Environment, University of South Carolina, Columbia, South Carolina, 29208, USA (staamadi@seoe.sc.edu) ²Anderson Cabot Center for Ocean Life, New England Aquarium, Boston, Massachusetts, 02110, USA

Seasonal migration of the critically endangered North Atlantic right whale (NARW), Eubalaena glacialis, exposes it to areas with high anthropogenic activity as it migrates between the Southeast US calving grounds and the Northern foraging grounds. Fundamental differences in vessel traffic, fishery type, and NARW behavior in the Southeast US calving grounds, the Northern foraging grounds and the Mid-Atlantic migration corridor creates a different risk environment for the NARW in each habitat. Given that the most vulnerable NARW demographic — breeding females and calves — are primarily found in the Southeast calving grounds, we examine the spatial and temporal patterns in anthropogenic threats in the Southeast calving grounds relative to the Northern foraging grounds and the migration corridor. NARW injury and sighting data (1980-2020) from the North Atlantic

Right Whale Consortium (NARWC) are analyzed by examining variations in the number of unique injury events per NARW and injury event type, the ratio of detected vessel strike injuries to sightings within a region, and interannual variability in vessel strike injuries within each region, taking into account the fact that detected injuries may not be indicative of the location where the injury occurred. Although reduced prey availability in the 2010s has been linked to reduced NARW use of the Southeast US calving grounds, overall, higher vessel strike injury ratios were seen for the calving grounds in the 2010s relative to the 2000s which may be due to a lack of regulations for vessels under 65 feet and poor compliance to the vessel speed rule in the calving grounds. This work has implications for tailoring management practices to the specific risk environment present in any particular NARW habitat, thereby increasing the efficacy of protective policies.

A Decision Support Tool for assisting multiinterest stakeholders in assessing the entanglement risk of large whales in commercial fishing gear

Shank, B.¹, Miller, A. S.¹, Solinger, L.², Huamani, A.², Franco, C.³, Asaro, M. J.¹

 ¹ NOAA Fisheries Northeast Fisheries Science Center, 166 Water Street, Woods Hole, Massachusetts, 02543, USA (burton.shank@noaa.gov)
 ² Integrated Statistics, 16 Sumner Street, Woods Hole, Massachusetts, 02543, USA
 ³ NOAA Fisheries Greater Atlantic Regional Fisheries Office, 55 Great Republic Drive, Gloucester, Massachusetts, 01930 USA

The Atlantic Large Whale Take Reduction Team (the TRT), formed in the United States under the Marine Mammal Protection Act in 1996, recommends measures to reduce mortalities and serious injuries of North Atlantic right whales (Eubalaena glacialis), humpback whales (Megaptera novaeangliae), and fin whales (Balaenoptera physalus) due to entanglement in commercial fixed gear (trap/pot and gillnet) fisheries along the US east coast. We developed a Decision Support Tool (the DST) to assist the TRT in their decision-making process. The DST estimates the relative risk and severity of whale entanglement based on the spatial overlap of whales and fishing gear and the relative lethality of different gear types. The spatial distribution of large whales is incorporated through habitat density models developed by Roberts et al. (2016) while the spatial

distribution of vertical lines from fixed gear fisheries utilizes a variety of state and federal fisherydependent data sources. The relative lethality index, used to compare the differences in risk attributed to different fishing gear configurations, is derived from the discrepancy between observed and predicted gear configurations observed on severely-entangled large whales. The DST can be configured and run quickly for simple scenarios, allowing stakeholders to rapidly evaluate various potential management actions but is also capable of running multiple complex, interacting scenarios. We describe the DST as an analytical model and stakeholder negotiation facilitator, discuss its present application, and explore pathways for future development and expansion.

Calvin's life history - a short film

Simmons, Au.¹, Cukierski, L.¹, Simmons, Ac.¹, Kneisel, A.¹, McWeeny, W.¹, Zildjian, G.¹, Willey, T.²

¹ The CALVIN Project, Adams School, 27 School Street, Castine, Maine, 04421, USA (aurora.rose2244@gmail.com; bmcweeny@castineschools.org) ² Thom Willey Film, P.O. Box 4, Southwest Harbor, Maine, 04679, USA

Twenty years ago the Calvineers picked Calvin, the right whale, for a mascot and a mentor. Calvin is now 31 years old and has experienced every joy and every trauma that right whales endure in an urban ocean. Calvin has been sighted by research teams 340 times and each time her behaviors have been recorded. The Calvineers have learned about right whales by studying Calvin's behavioral life history and they have produced PowerPoints that feature Calvin's experiences. Every aspect of the Endangered North Atlantic right whale is illuminated by Calvin's life. The Calvineers requested behavioral data from the Right Whale Consortium so they could make a display timeline of Calvin's life. While working on the timeline they had the idea that the story unfolding would make a great film. The Calvineers hired a filmmaker and a drama coach. They collectively wrote the script, filmed, directed and acted for the film. But Calvin is not the only right whale with an extensive sighting history. All of the more than 700 known right whales have a similar sighting and behavioral history. So, this film is dedicated to the scientists who collect, analyze and report the overwhelming amount of data about North Atlantic right whales. It is hoped that people will come to understand the wealth of science that exists about right whales through this film. Perhaps skeptics, who

say the science is not good enough, will realize that there is solid scientific evidence available to make sound decisions about saving the North Atlantic right whales from extinction. When all the data is considered, there is no denying that new rules have to be authorized immediately or right whales in the North Atlantic are doomed.

Speeding towards extinction: Vessel strikes threaten North Atlantic right whales

Singer, J.¹, O'Donnel, K.²

 ¹Oceana, 1025 Connecticut Ave, NW Washington, DC 20036, USA (jsinger@oceana.org)
 ² Oceana, 99 Pacific St, Monterey, California, 93940, USA

Collisions with vessels are driving North Atlantic right whales toward extinction. Research suggests that if vessels slow down to 10 knots or less, they can reduce the risk of death by vessel strikes by 80 to 90 percent. The U.S. government has established mandatory and voluntary slow zones to protect North Atlantic right whales. Using self-reported data by vessels through Automated Identification System (AIS) transmissions compiled through the Global Fishing Watch (GFW) mapping platform, Oceana analyzed the behavior of speeding vessels to determine compliance and cooperation in mandatory Seasonal Management Areas (SMAs) and voluntary Dynamic Management Areas (DMAs), respectively. Compliance and cooperation through both mandatory and voluntary slow zones were poor, with an average of 84.32% non-compliance in SMAs and 82.06% non-cooperation in DMAs across the research period. This analysis suggests that current measures are not sufficient to slow vessel traffic and reduce the risk of vessel strikes to North Atlantic right whales, and significant revisions to current safeguards are necessary.

Abundance and energy density of subsurface layers of *Calanus* spp. in the southern Gulf of St. Lawrence in spring 2022

Sorochan, K. A.¹, Perrin, G.², Plourde, S.², Helenius, L. K.¹, Johnson, C. L.¹

 ¹Fisheries and Oceans Canada, Bedford Institute of Oceanography, Dartmouth, Nova Scotia, B2Y 4A2, Canada (Kevin.Sorochan@dfo-mpo.gc.ca)
 ²Fisheries and Oceans Canada, Institut Maurice-Lamontagne, Mont-Joli, Québec, G5H 3Z4, Canada

A substantial proportion of the population of the North Atlantic right whale (NARW). Eubalaena glacialis, has visited the southern Gulf of St. Lawrence (sGSL) each year since the late 2010s. In this region, copepods (*Calanus* spp.) are an important component of the NARW diet; however, direct measurements of prey abundance (ind m⁻³) and estimates of energy density (kJ m⁻³) at fine scales that are relevant to NARW feeding are scarce. We quantified vertical distribution of Calanus spp. (3-m resolution) using a Video Plankton Recorder (VPR) and the species-stage composition of Calanus spp. in 40-m depth bins using depth-stratified plankton nets at 48 station occupations during 24 May-9 June. 2022. In each VPR profile, we converted the maximum abundance of *Calanus* spp. to energy density using copepod energy content ind⁻¹ obtained from a subset of stations (n = 15). Maximum abundances of *Calanus* spp. typically occurred in a layer 10-20 m above the bottom at depths ranging between 50-90 m. The bottom 40-m depth strata was generally dominated by stage CIV of Calanus hyperboreus, characterized by a mean energy content of 13.4 J ind⁻¹. Maximum abundances and energy densities were ca. 1500 ind m⁻³ and 20 kJ m⁻³, respectively. The observed prey energy densities are consistent with minimum energy demands of a resting female NARW reported in a recent analysis of NARW bioenergetics; however, the NARW may be capable of locating higher-density prey layers than we observed. Our results highlight the potentially important contribution of near-bottom aggregations of C. hyperboreus to the NARW diet in the sGSL in spring.

Abundance estimates of North Atlantic right whales in eastern Canada from aerial linetransect surveys between 2017 and 2022

St-Pierre, A. P.¹, Gosselin, J.F.¹, Harvey, V.¹, Sauvé, C. C.¹, Ollier, A.¹, Lawson, J. W.², Goulet, P. J.² Davis-Marsh, A.²

¹Maurice Lamontange Institute, Department of Fisheries and Oceans Canada, Mont-Joli, Quebec, G5H 3Z4, Canada

(anne.provencherst-pierre@dfo-mpo.gc.ca) ² Northwest Atlantic Fisheries Centre, Department of Fisheries and Oceans Canada, St. John's, Newfoundland, A1C 5X1, Canada

Since 2017, the Department of Fisheries and Oceans (DFO) Canada monitors the distribution of North Atlantic Right Whales (NARW) in Canadian waters through aerial surveys. These visual line-transect

surveys follow a systematic design over the Gulf of St. Lawrence (GSL). Bay of Fundy. Scotian shelf. and Grand Banks. Using 201 NARW sightings obtained in passing mode during surveys from 2017 to 2022, strata-specific abundance indices were derived using distance sampling models. Across years, 94% of the NARW sightings occurred in the southern GSL region, especially in the western stratum of this region. Preliminary analyses show that surface abundance indices of NARW varied among and within years in the southern GSL, with the highest abundance observed at 71 individuals (SE=38) in June of 2018. In 2022 specifically, abundance indices in the southwestern GSL stratum varied over time from null abundances at the beginning (April) and end (November) of the aerial survey season, to peaks in abundance reaching 39 individuals in early June and in late July (SE=24 and 23, respectively).

Visual line-transect surveys of cetaceans are subject to biases resulting in surface indices underestimating abundance due to 1) whales being present in the region surveyed but unavailable to observers while diving (availability bias), and 2) whales available but missed by observers (perception bias). Availability bias correction factors are being developed based on tagging data and closing procedures carried out during surveys. Double-observer methods were implemented during surveys to allow mark-recapture distance-sampling analyses to estimate perception bias. Preliminary analyses suggest a perception bias of 0.62 (SE=0.07) for primary observers, equivalent to increasing surface abundance indices by a factor of 1.61. Once fully corrected, these abundance estimates will provide key information on seasonal and interannual variations in the abundance and distribution of NARW in Canadian waters over the past six years.

Near real time prediction of the North Atlantic right whales' distribution in the Gulf of St. Lawrence

Thiéry, F.¹, Maps, F.¹, Pendleton, D.², Belanger, S.³, Jaegler, T.³, Mohammadpour, A.^{1,2}

 ¹ Université de Laval, Département de Biologie, Pavillon Alexandre Vachon, 1045, avenue de la médecine, Québec, G1V 0A6, Canada (fanny.thiery.1@ulaval.ca)
 ² Anderson Cabot Center for Ocean Life, New England Aquarium, Central Wharf, Boston, Massachusetts, 02110, USA ³ Université du Québec à Rimouski, Campus de Rimouski, Département de biologie, chimie et géographie, 300 allée des Ursulines, C.P. 3300, succ. A, Rimouski, Québec, G5L 3A1, Canada

The abrupt shift in the North Atlantic right whale foraging area that has been observed since the mid-2010s rapidly came to a head in 2017, when at least 15 individuals (out of a little more than 350 individuals) have been found dead in Canadian waters they came to rely on more and more. Most of the deaths have been attributed to unfortunate ship strikes and entanglement with fishing gears.

As a result, the Canadian government has taken mitigation measures in areas where whale encounters are likely, yet an efficient implementation of this policy requires a more accurate knowledge of the right whale distribution and ecology. Since the area of study is large and the whales are few, surveys by ships and plane, passive acoustic sensor arrays and citizen reports are all useful, but they are not sufficient yet to improve the situation significantly if they are not integrated coherently. To support these efforts, the SIMBA project (Système Intégré de Modélisation de la Baleine noire de l'Atlantique) aims at predicting right whales' distribution on the Northwest Atlantic shelf by using the most recent satellite imagery and sightings data to predict the probability of presence of North Atlantic Right Whales individuals at a fine spatio-temporal scale in the Gulf of St. Lawrence. Here we present preliminary results from ensemble models of the right whale distribution, based on both statistical and machine learning approaches. This aims at helping decision-makers and mariners to make more efficient recommendations regarding possible restrictions to human activities in areas likely to shelter right whales.

What's in a biopsy: maximizing the use of skin and blubber for North Atlantic right whale health assessment research

Trego, M. L.¹, Rowles, T.², Cholewiak, D.³

¹West Coast Regional Office, NOAA Fisheries, Seattle, Washington, USA (marisa.trego@noaa.gov) ²NOAA Headquarters, NOAA Fisheries, Silver Spring, Maryland, USA ³Northeast Fisheries Science Center, NOAA Fisheries, Woods Hole, Massachusetts, USA

North Atlantic right whales are exposed to a myriad of anthropogenic and natural stressors that impact

individual and population health. A transboundary necropsy collaboration between the U.S. and Canada is improving our assessment of cause of death and diseases in stranded individuals. A better understanding of the sublethal or cumulative impacts of stressors on right whale health and reproduction in the wild is essential for improving population management and supporting recovery. Investigating health in wild cetacean populations is a unique challenge given the limited availability of sample types typically used for health assessment. Newer tools and technologies that use remote biopsies composed of skin and blubber offer promising insight into the physiological health and life history in wild marine mammals. Currently, research partners have individualized sample collection needs specific to discreet projects with limited scope. As part of our efforts to build a community of practice for right whale health assessment, we are developing new sample collection and processing protocols that aim to extend and maximize the use of samples for longterm, integrated health assessment research, including the use of epigenetics, transcriptomics, lipidomics, and hormone analyses. When combined, the broad application of tools like these have the potential to provide a deeper understanding of the link between stressor exposure and quantifiable impacts to individual and population health, including reproductive success. Coordination and collaboration between partners in the U.S. and Canada, as well as with the southern hemisphere right whale community, could further strengthen health assessment research on this critically endangered species.

Measuring weak breaking strength gear modifications before and after use in Atlantic Canadian fixed-gear fisheries

Urbancic, K.¹, Skripsky, S.¹, Drake, H.¹, Vézina, E.¹, Brillant, S.^{1,2}

 ¹ Canadian Wildlife Federation, Halifax, Nova Scotia, B3S 1A9, Canada (Krysu@cwf-fcf.org)
 ² Department of Oceanography, Dalhousie University, Halifax, Nova Scotia, B3H 4R2, Canada

In 2022, weak breaking strength gear requirements, believed to alleviate the severity of entanglements for critically endangered North Atlantic right whales, were implemented in US fixed-gear fisheries. To meet comparability standards under the Marine Mammal Protection Act, Fisheries and Oceans Canada plans to implement similar requirements in non-tended fixed-gear fisheries in 2024. As of July

2023, DFO has not confirmed how they will approve and regulate gear requirements for this measure. Our study aimed to identify gear modifications on the market that would meet expected standards for weak breaking strength gear (i.e., 1700 lbf + 10%) and to evaluate their change in breaking strength after use in Canadian commercial fisheries. This was informed with information from the Northeast Fisheries Science Center, which currently approves gear modifications for use in US fisheries and from international and North American standards for testing fiber rope. Control samples consisted of 20 types of sleeves, links, rope, and other contrivances marketed as weak breaking strength gear modifications or as having a load threshold of 1700 lbf or less. These samples were tested in new condition to determine if they meet this standard based on their average breaking strength. Of these 20 controls, 10 types were tested after use in simulated fishing trials (≤ 13 hauls) and 5 types after use by harvesters for one fishing season (50-60 hauls). When new, 7 of these 20 types had breaking strengths above 1700 lbf + 10% (i.e., 65% passing rate). Notably, the breaking strengths of the weak ropes that were tested following use were all reduced, many to well-below safe working load limits. These findings have implications for the implementation of weak breaking strength gear modifications in Atlantic Canadian fisheries, specifically regarding their safeuse and seasonal replacement rates.

Fisheries and Oceans Canada: An update on research and monitoring activities for North Atlantic right whales (*Eubalaena glacialis*)

Vanderlaan, A.S.M.¹, Allain, R.², Aulanier, F.³, Bennour, L.², Beslin, W.A.M.¹, Boehner, L.¹, Brennan, C.E.¹, Buffet, K.¹, Comeau, S.⁴, Dufour, M.², Duquette, K.³, Elliott, M.³, Emery, P.¹, Furey, G.⁴, Gosselin, J.F.³, Goulet, P.⁴, Harvey, V.³, Heaslip, S.G.¹, Holub, R.⁴, Johnson, C.L.¹, Juif, C.³, Labbé, A.⁵, Lacroix-Lepage, C.², Lesage, V.³, Lawson, J.W.⁴, Leblanc C.², McDermid, J.², Moors-Murphy, H.B.¹, Mosnier, A.³, Murphy, A.⁴, Murphy, M.¹, Ollier, A.³, Plourde, S.³, St-Pierre, A.P.³, Ramp, C.³, Ratelle, S.², Robichaud, M.F.², Rousseau, M.³, Roy, N.³, Royer, P.³, Sanchez, M.¹, Sheppard, L.⁴, Simard, Y.³, Sorochan, K.A.¹, Thompson, E.², Walker, R.¹, Xu, J.¹

¹Fisheries and Oceans Canada, Bedford Institute of Oceanography, 1 Challenger Drive, Dartmouth, Nova Scotia, Canada (angelia.vanderlaan@dfompo.gc.ca)

²Fisheries and Oceans Canada, Gulf Fisheries Centre, 343 Université Avenue, Moncton, New Brunswick, Canada
³Fisheries and Oceans Canada, Institut Maurice-Lamontagne, 850 Rte de la Mer, Mont-Joli, Québec, Canada

 ⁴Fisheries and Oceans Canada, North Atlantic Fisheries Centre, 80 E White Hills Road, St. Johns, Newfoundland and Labrador, Canada
 ⁵Fisheries and Oceans Canada, National Headquarters, 200 Kent Street, Ottawa, Ontario, Canada

Fisheries and Oceans Canada (DFO) continues to conduct research on the critically endangered North Atlantic right whale (NARW, Eubalaena glacialis) with initiatives including monitoring through systemic aerial surveys and passive acoustics, and habitat, prey, threat, and satellite-tagging studies. Systematic aerial surveys to document the spatiotemporal distribution of NARWs in Canadian waters started in mid-April, with multiple passes of the southern Gulf of St. Lawrence (GSL) supporting the development of species distribution models. Additional surveys were undertaken in the northern GSL, Cabot Strait, and waters off Newfoundland and Labrador. Passive acoustic monitoring (PAM) for NARWs continues with nine near real time buoys in the GSL and the first operational year of the Whale Acoustic Slocum Program. Archival PAM continues at a number of sites including the GSL, the NARW critical habitats, across the Cabot Strait, sites along the edge of the Scotian Shelf, the Laurentian Channel, Placentia Bay, and the Grand Banks. In addition to field testing a pop-up PAM system, whale call propagation studies via playbacks were conducted in nearshore and offshore Newfoundland waters. Prey studies incorporating field observations of *Calanus spp.* spatial distributions in the southern GSL and bio-physical Calanus hyperboreus modelling are in progress to characterize processes influencing foraging habitat. Transboundary species distribution model development for NARW prey, and analysis of Calanus size and energy content as proxies for prey quality are also underway. Satellite tagging documenting NARW diving behaviour in relation to prev distribution and abundance was pursued in July 2023 to help estimate collision and entanglement risks. DFO continues to curate the NARW imagery submitted to and collected by the Government of Canada, and a site fidelity study is underway to examine decadal changes in Canadian habitat use and occupancy based on photo-identified NARWs. This presentation summarizes the NARW research undertaken by DFO and its collaborators.

A new statistical method for estimating the population size of the North Atlantic right whale

Wang, S.¹, Zhong, L.², Everson, P.¹, Byun, S.¹, Dos Anjos, V.¹, Kim, J.¹, Li, Z.¹, Shew, H.¹, Thongthai, N.¹, Vernier, T.¹, Yadav, E.¹, Xu, C.¹, Roberts, D.³

¹Department of Mathematics and Statistics, Swarthmore College, Swarthmore, Pennsylvania, 19081, USA (scwang@swarthmore.edu) ²Department of Economics, Cheung Kong Graduate School of Business, Beijing, 100738, China ³School of Anthropology and Conservation, University of Kent, Canterbury, CT2 7NR, UK

We estimate the population size of the North Atlantic right whale using a novel Bayesian statistical framework. Two challenges in estimating population size are (1) some whales that have been sighted are now dead, and (2) some living whales may never have been sighted. We account for the first issue by estimating the probability that each sighted whale is currently alive, given its sighting record in the NARWC database. These probabilities are then adjusted using additional information about each whale, such as whether it has been entangled or struck by a vessel. Based on the adjusted probabilities, we randomly simulate a dataset consisting of whales thought to be alive. We then apply to this dataset a method from statistical ecology for estimating the number of never-sighted individuals. This estimate is added to the number of whales thought to be alive to arrive at an estimate of population size. We then repeat this process, arriving at a posterior distribution of estimated population sizes that accounts for uncertainty in both the current status of sighted whales, and the number of neversighted whales. Our estimates of current population size are consistent with estimates from the Pace et al (2017) model, confirming the urgent need for conserving this species.

Are New York Bight copepods abundant and energy-rich enough to be prey for North Atlantic right whales?

Warren, J.¹, Carlowicz Lee, R.¹, Keiling, T.¹, Escalante, M.¹.

¹ School of Marine and Atmospheric Sciences, Stony Brook University, 239 Montauk Hwy, Southampton, New York, 11968, USA (joe.warren@stonybrook.edu)

North Atlantic right whales regularly travel through the waters of the New York Bight during their seasonal coastal migrations, however it is not known whether they forage in this area. Vertical net tow samples (25 m depth to the surface) from Long Island out to the shelf break were collected during seasonal surveys from 2019 to 2021. Abundance $(\# / m^3)$ of *C. finmarchicus* and other common copepod species varied greatly both within and among cruises with peak densities of > 4.000 C. finmarchicus / m³ in spring 2019. Lipid content of C. finmarchicus was calculated using literature values of energy density and imaging techniques to measure lipid volume in individual animals. These data provide a way to assess volumetric energy density (Joules / m³) of the copepod preyfield in this region, a metric relevant to copepod predators. In addition to C. finmarchicus, we assessed the energetic contributions of two smaller, but also abundant copepods (Centropages *typicus*, *Temora longicornis*) which occasionally were more important than C. finmarchicus to the overall copepod biovolume or volumetric energy density. The results from the New York Bight were compared with samples from two regions (Cape Cod Bay, Gulf of Maine) which historically have been copepod-rich areas and important feeding grounds for NARWs.

Current NARW passive acoustic monitoring project updates from the NEFSC

Wilder, J.¹; Baumgartner, M.²; Davis, G.³; Koilpillai, H.¹; Tennant, S.¹; Transue, L.¹; Walker, J.^{1,4}, Van Parijs, S.³

 ¹ Under Contract with the NOAA NMFS Northeast Fisheries Science Center, 166 Water Street, Woods Hole, Massachusetts, 02543, USA (julianne.wilder@noaa.gov)
 ² Woods Hole Oceanographic Institution, Woods Hole, Massachusetts, 02543, USA
 ³ NOAA NMFS Northeast Fisheries Science Center, 166 Water Street, Woods Hole, Massachusetts, 02543, USA
 ⁴ Walker Environmental Research LLC, 108 Echo Rd, Brunswick, Maine, 04011, USA

The Passive Acoustic Research Group at the Northeast Fisheries Science Center continues to expand its passive acoustic monitoring (PAM) program and develop new approaches for using PAM data to address science and management needs. In collaboration with partners, PAM recorders are deployed in U.S. waters along the Northwestern Atlantic, focused on areas including the Gulf of Maine, the Massachusetts/Rhode Island wind energy lease areas, National Marine Sanctuaries, and the Mid-Atlantic. In 2023, 45 recorders have been deployed (expanding from the 15 continuous archival bottom-mounted recording sites starting in 2020), in addition to over 20 real-time gliders and moored surface buoys. Results on NARW detections will be presented. Additionally, we released the Passive Acoustic Cetacean Map (PACM), a public online web application that displays species detections from our PAM data and that of a wide number of collaborators for a complete look at PAM work in the western North Atlantic. Passive Acoustic Reporting System Templates are available online to submit PAM detection data for all species to be displayed on PACM. We encourage any collaborators to contact us and contribute your detection data to provide a more comprehensive dataset. We are nearing completion of an acoustic database where detection data can be requested and accessed similarly to current North Atlantic Right Whale Consortium datasets. We have also worked with partners to facilitate a proposed PAM grid network (from Van Parijs et al. 2021) to collaborate on where acoustic effort occurs, avoiding duplicate effort and conducting wider PAM coverage as a whole. Updates will be provided for all of these innovative, collaborative ways that we use to display, process, and serve up passive acoustic data, allowing for improved data exploration and understanding.

NARWC Student/Early Career Roundtable Hosts

12:00-1:15pm AT (please note time zone)

Hosts listed below will be available for informal conversation about their work, interests, and pathway to where they are now.

In person Look for tables labeled with host name

Kim Davies, New Brunswick, University researcher/professor

Dr. Davies is an Associate Professor at the University of New Brunswick, Canada. She has been working on right whale research and conservation since 2007. Her lab's interests are in oceanography, foraging habitat, dynamic conservation and passive acoustic monitoring. Her lab does a lot of remote sensing work using robots, and shipboard work. We are recruiting, so come visit this round table to learn more about the lab!

Jeffry Fasick, Florida, University researcher/professor

Dr. Jeffry Fasick is an Associate Professor and the Assistant Dean of the College of Natural and Health Sciences at the University of Tampa. His research focuses on marine sensory systems, specifically the visual foraging ecology of marine mammals, sharks and marine fish. Dr. Fasick teaches Introduction to Biology, Genetics, and Molecular Biology and is a mentor to undergraduate research students at the University of Tampa.

Julie Huntington, Newfoundland, NGO scientist

Julie Huntington started disentangling whales in 1988 after being offered a job by Dr. Jon Lien. Her fishing background was bottom trawling in Australia, after which she attended the Australian Maritime College where she studied fisheries technology and operations management. She moved to Newfoundland, completed a biology degree at MUN, worked as a SCUBA instructor and began to work with several non profit environmental groups as director and as a board member. In 2001, she and her husband, Wayne Ledwell, formed the Whale Release and Strandings program and took over the disentanglement program in Newfoundland.

Dan Linden, Massachusetts, NOAA scientist

Dan joined NOAA Fisheries in 2016 after postdocs with the University of Maine and Cornell University (both at USGS Coop Units). At the regional office in Gloucester, he worked on fisheries monitoring and bycatch estimation, contributing support to the development of Amendment 23 and electronic monitoring programs in the Northeast multispecies fishery. While serving as a member of the Population Evaluation Tool subgroup, he helped with development of an assessment framework for quantifying extinction risk of North Atlantic right whales. In 2022, Dan joined the Northeast Fisheries Science Center to work on large whale population monitoring and estimation methods.

Nadine Lysiak, Maine, University researcher/professor

I am a Research Scientist in the Wildlife & Ocean Health Lab at the New England Aquarium (Boston, MA) and a faculty member at the Shoals Marine Lab (Univ. of NH). My research focuses on biogeochemistry (stable isotopes, hormones, contaminants) of bowhead and right

whale baleen. Prior to working at NEAq, I held research positions at NOAA Fisheries and the Woods Hole Oceanographic Institution, as well as many years as a faculty member at various institutions in the New England region. When working with students, I most enjoy discussing creative ways to visualize and communicate science, overcoming barriers for women in STEM, and navigating imposter syndrome (it impacts everyone!!). I live in midcoast Maine and volunteer with the Maine Coalition for North Atlantic Right Whales - working to provide a science-based narrative around conflicts between the Maine lobster industry and North Atlantic right whale conservation.

Erin Meyer-Gutbrod, South Carolina, University researcher/professor

Dr. Erin Meyer-Gutbrod is an Assistant Professor in the School of the Earth, Ocean and Environment at the University of South Carolina. She earned a BS in Physics at the University of Notre Dame and a PhD in Earth and Atmospheric Science at Cornell University. She is a quantitative marine ecologist that uses statistical, demographic and spatial models to understand how marine species respond to environmental processes. Erin also serves on the Justice, Equity, Diversity & Inclusion (JEDI) committee for The Oceanography Society and edits a quarterly JEDI column in Oceanography magazine.

Laura Morse, New England, Industry scientist

Laura Morse is a Director of Environmental Compliance and Strategy at Invenergy where she leads federal, state and local permitting for offshore wind and provides strategic input to the offshore wind business unit for the company. Laura has over 25 years of science, conservation, management and regulatory experience focused on the marine environment. Laura has held senior level advisory positions for several energy developers and has pioneered innovative research, mitigation and monitoring programs for the energy industry. As a field biologist Laura spent many years participating in aerial and shipboard marine mammal surveys worldwide and has been fortunate to support research for all 3 species of right whales.

Jessica Redfern, Massachusetts, NGO scientist

Dr. Jessica Redfern is the Associate Vice President of Ocean Conservation Science at the New England Aquarium's Anderson Cabot Center for Ocean Life. The Center is the New England Aquarium's dedicated research arm and uses science, policy, and market-based solutions to promote ocean-friendly practices and protect marine species and habitats. The Center's Ocean Conservation Science is comprised of four programs that: 1) lead research and conservation efforts on the critically endangered North Atlantic right whale; 2) use cutting-edge technology to investigate critical fisheries issues; 3) assess risks to marine species from human activities and climate change; and 4) use an integrated approach to assessing wildlife health. Jessica develops cetacean-habitat models and uses predictions from these models to assess risk to cetaceans. Her current projects include assessing the risk of ships striking whales, identifying oceanographic features associated with areas of high marine mammal diversity, and understanding the potential effects of wind energy development on marine mammals.

Kevin Sorochan, Nova Scotia, DFO scientist

Kevin Sorochan is an Aquatic Biologist at the Bedford Institute of Oceanography, located in Dartmouth Nova Scotia, Canada. The current focus of Kevin's research is characterization of spatial and temporal variation in North Atlantic right whale prey, primarily in the Gulf of St.

Lawrence. Kevin was born and raised on Vancouver Island in British Columbia. He unknowingly began his career in marine biology and ecology at the University of Victoria where he attended formative courses at Bamfield Marine Science Centre and completed an honours project on marine invertebrate functional morphology. After graduating with a BSc in Biology, Kevin obtained a MSc in Biology at the University of Prince Edward Island in 2012 and PhD in Oceanography at Dalhousie University in 2017. During his MSc and PhD, Kevin studied the ecology of planktonic larval stages of benthic marine invertebrates, where he (struggled mightily and) gained experience in the field of biological oceanography and zooplankton ecology. Kevin is grateful to his mentors that challenged and supported him throughout his career as a student and currently as a zooplankton ecologist.

Erin Summers, Maine, State scientist/manager

Erin Summers has her master's degree in Marine Biology from Boston University's Marine Program. She has worked on a number of right whale related projects over the last nineteen years in various capacities. At her current position at the Maine Department of Marine Resources, she is the Director for the newly created Division of Marine Mammal Research. Erin is the State of Maine's representative on the Atlantic Large Whale Take Reduction Team, the lead of the Northeast Implementation Team for the Right Whale Recovery Plan, and a member of the Atlantic Scientific Review Group. Erin's current work in Maine includes creating new right whale monitoring and assessment initiatives, as well as innovative and on-demand fishing gear testing in the Gulf of Maine to inform management decisions to reduce the risk of entanglement for right whales.

Remote

Zoom link located on meeting page at www.narwc.org

Sarah Fortune, Nova Scotia, University researcher/professor

Sarah is a marine ecologist primarily interested in studying whale movement, habitat-use, diet, feeding ecology and bioenergetics. She integrates oceanography, animal behaviour and physiology into her research combining empirical, remotely sensed and modelled data. Understanding how large whales are likely to contend with climate-induced shifts in prey quality and quantity is a central focus of her research. She enjoys incorporating new technology to better understand complex predator-prey relationships in Arctic and temperate environments.

Clay George, Southeast US, NOAA scientist

Clay George began working on North Atlantic right whale research and management in the mid-2000s as the state marine mammal biologist for the Georgia Department of Natural Resources. Clay recently joined NOAA Fisheries, where he coordinates large whale recovery efforts for NOAA Fisheries Southeast Region. Clay received his MS from the University of Georgia for a thesis on the reproductive ecology of American oystercatchers. He has a BA in biology and English from the University of North Carolina at Chapel Hill. He is based in Brunswick, GA.

Hansen Johnson, Nova Scotia/Massachusetts, University/NGO researcher

I finished my PhD at Dalhousie University in the spring of 2022. I spent the next year at sea in various capacities before recently joining the New England Aquarium as a research scientist.

Most of my research aims to improve conservation outcomes for right whales and other species using a variety of tools including passive acoustics, habitat monitoring, and simulations.

Bob Lynch, Massachusetts, NGO scientist

Bob Lynch received and B.S. in Zoology from the University of New Hampshire in 2009. From 2011 to 2015, he split his time conducting aerial surveys for large whales in the Gulf of Maine and the Alaskan Arctic. Since 2014, he has worked as a member of the Marine Animal Entanglement Response (MAER) program at the Center for Coastal Studies. There he is a Level-5 large whale entanglement responder, trains others on whale disentanglement techniques, and assists with a variety of other research activities in the Gulf of Maine mainly focused on large whales and sea turtles.

Kara Shervanick, Southeast, NOAA manager

Kara Shervanick is the NOAA Fisheries Southeast Regional right whale coordinator. In addition to specific right whale work, she has been involved with Take Reduction Teams, marine mammal stock assessment policies, on-demand (ropeless) fishing in the Southeast, and Rice's whale conservation and management. Kara earned her Masters from Duke University Nicholas School of the Environment and Duke Marine Lab (North Carolina), her Bachelors from Trinity University (San Antonio, TX), and grew up in Southern New Mexico. She is based in St. Petersburg, FL.

Ebru Unal, Connecticut, NGO scientist

Dr Ebru Unal is a Research Scientist at Mystic Aquarium mainly focused on utilizing molecular tools to assess health and immune status in marine mammals. Growing up in Turkey by the Mediterranean Sea and inspired by the ocean, Unal majored in Molecular Biology and Genetics and received her MSc degree in Marine Sciences, both in Turkey. During her master's studies, Unal received a fellowship from the University of Washington to serve as a visiting research scientist at the School of Oceanography, which was instrumental in starting her career in the US. Unal earned her PhD in Oceanography from the Department of Marine Sciences at the University of Connecticut focused on population genetics and genomics of zooplankton. Since her employment at Mystic Aquarium in 2014, Unal transitioned to studying marine mammals to explore the links between gene expression and health, while also working on developing environmental DNA based tools for the detection of marine mammal and sea turtle species in seawater.

Leslie Ward, Florida, State scientist/manager

Leslie Ward-Geiger leads the Florida Fish and Wildlife Conservation Commission's statewide scientific research and rescue program for marine mammal conservation. She oversees a staff greater than 50 researchers and professionals that conduct applied research on marine mammal conservation and implements wildlife rescue operations. She directs the development of long-term research goals and strategies in conjunction with state and federal managers and participates in multi-agency working groups, including NOAA Fisheries Southeast U.S. Right Whale Recovery Plan Implementation Team (SEIT). Leslie has participated in SEIT functions for over 25 years and has served as Team Leader since 2010.

Melanie White, Southeast US, NGO scientist

Melanie White is the project manager for the NARW conservation program for Clearwater Marine Aquarium Research Institute. She manages three field teams that conduct aerial surveys on the calving grounds for NARW every winter. Melanie has been flying NARW surveys since December 2005 and has been based in Florida, South Carolina, and Georgia. She works as an observer, survey coordinator and field supervisor monitoring the location, individual identification, and real-time vessel mitigation for right whales.

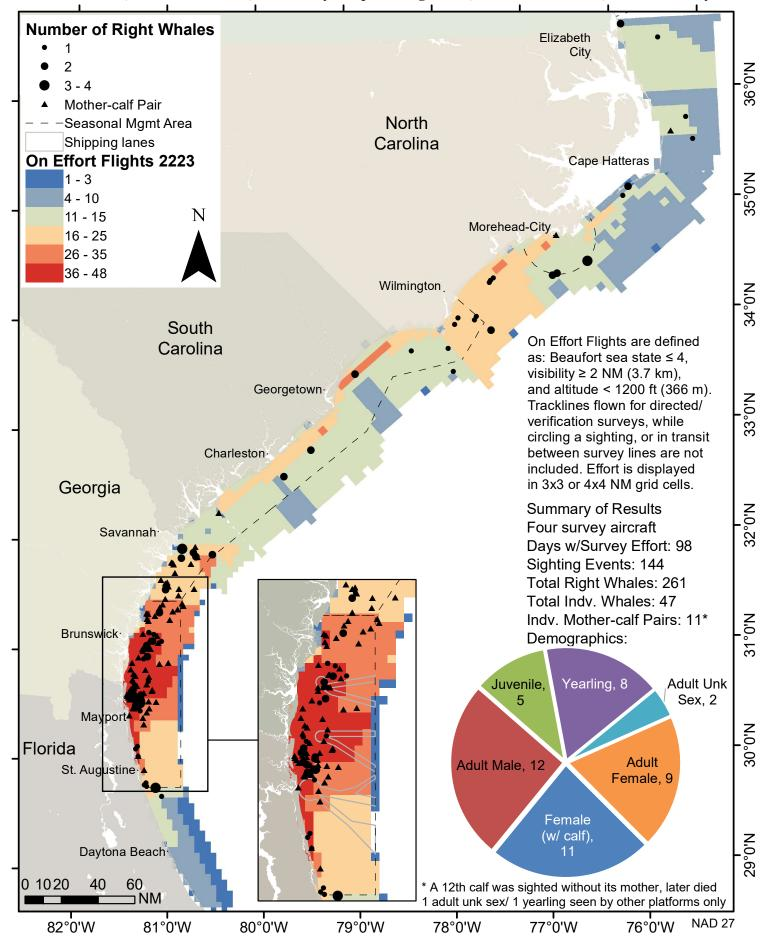


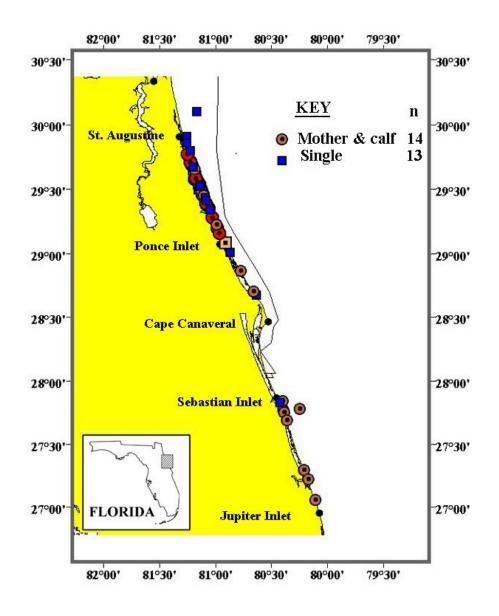
Southeast U.S. Aerial Surveys November 15, 2022 – April 15, 2023

Clearwater Marine Aquarium Research Institute Florida Fish and Wildlife Conservation Commission Funding provided by: FWC, Georgia Department of Natural

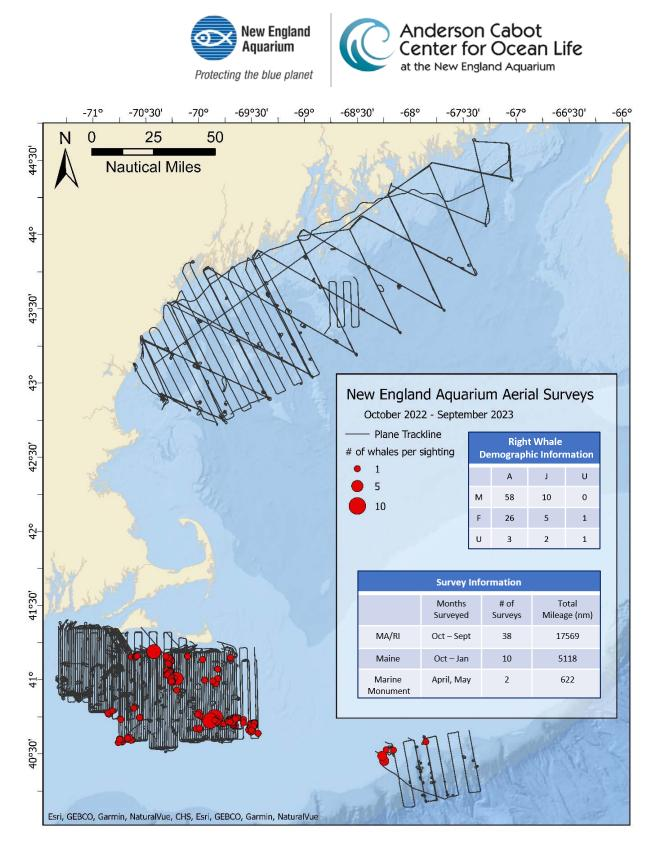


Resources, NOAA Fisheries, U.S. Army Corps of Engineers, U.S. Coast Guard, and U.S. Navy



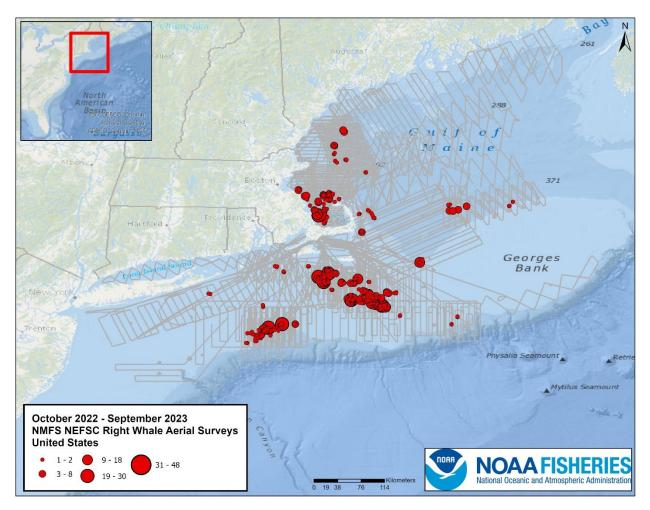


Verified right whale sightings during the 2022–23 SEUS season by the volunteer sighting network, through the combined efforts of the Marine Resources Council and the Marineland Right Whale Project. The boundary of the right whale critical habitat is shown seaward of the coastline.

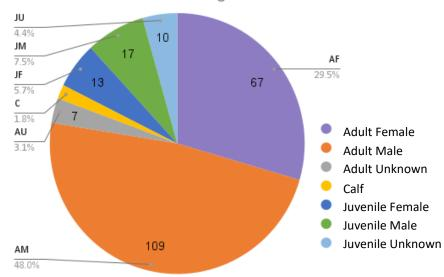


Survey team: Orla O'Brien, Katherine McKenna, Sharon Hsu, Meghan Bradley **Surveys supported by:** BOEM, Conservation Law Foundation, DOE, Duke University, Massachusetts Clean Energy Center, NOAA, and a private foundation; surveys conducted under NMFS research permit 25739.

NMFS Northeast Right Whale Aerial Surveys October 2022 - September 2023 United States



- NOAA Twin Otter conducted 88 surveys in the US from October 6, 2022 September 1, 2023
- Total flight time (including transits) was 550.5 hours
- Sighted 228 unique right whales

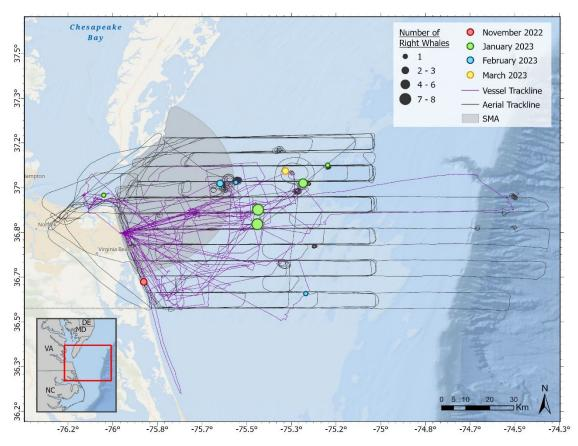


Count of Sex and Age Class

Aerial & vessel surveys off VA/NC Mid-Atlantic conducted by HDR Inc. and NAVFAC Atlantic

November 2022 to March 2023





Month	No. of aerial survey days	Aerial Trackline miles (nm)	No. of vessel survey days	Vessel Trackline miles (nm)	No. unique whales identified per month (aerial)	No. unique whales identified per month (vessel)	No. new whales identified for the season (aerial)	No. new whales identified for the season (vessel)	Total No. new whales identified for the season
November	1	445	3	243	2	2	2	0	2
December	1	472	3	235	0	0	0	0	0
January	1	447	9	627	7	16	7	10	17
February	2	948	7	550	7	9	5	1	6
March	3	1,616	3	304	2	2	1	1	2
Totals	8	3,928	25	1,959	18	29	15	12	27

HDR Inc. conducted 8 aerial surveys aboard a Cessna 337 from 22 November 2022 to 20 March 2023

Right whales were observed on 4 of 8 aerial survey days

HDR Inc. conducted 25 vessel surveys from 8-m – 20m vessels from 21 November – 20 March 2023

• Right whales were observed on 8 of 25 vessel survey days

• Across all platforms, HDR documented 27 individual right whales, including:

Age Class	Female	Male	Unknown
Adult	6	12	1
Juvenile	3	2	2
Calf	0	0	1

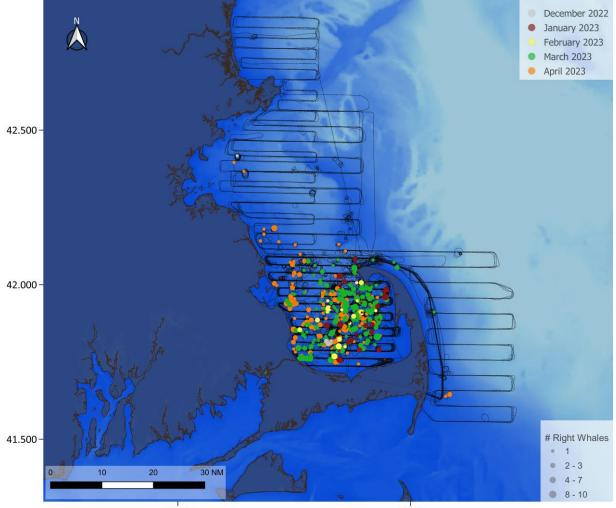
Vessel team: Dan Engelhaupt, Amy Engelhaupt & Jessica Aschettino / Aerial team: Todd Pusser, Jackie Bort Thornton & Justin Fuller Additional support from: Joel Bell & Danielle Jones

Research conducted under NMFS Permit #21482 issued to Dan Engelhaupt, HDR; This project is funded by U.S. Fleet Forces Command and managed by Naval Facilities Engineering Systems Command Atlantic as part of the U.S. Navy's Marine Species Monitoring Program.



Aerial surveys for right whales in Cape Cod Bay and adjacent waters by the Center for Coastal Studies Right Whale Ecology Program

December 2022 to May 2023



-71.000

-70.000

Month	No. of aerial survey days	Trackline miles (nm)	No. unique right whales identified per month	No. of new individuals for season
December	2	532	6	6
January	6	1406	45	41
February	5	1421	28	17
March	10	2186	125	90
April	7	1355	122	38
Мау	4	1038	0	0
Total	34	7937		192

• CCS conducted 34 aerial surveys aboard Cessna 337 & O-2 Skymaster from 21 December 2022 to 12 May 2023

• Right whales were observed on 28 of 34 aerial survey days

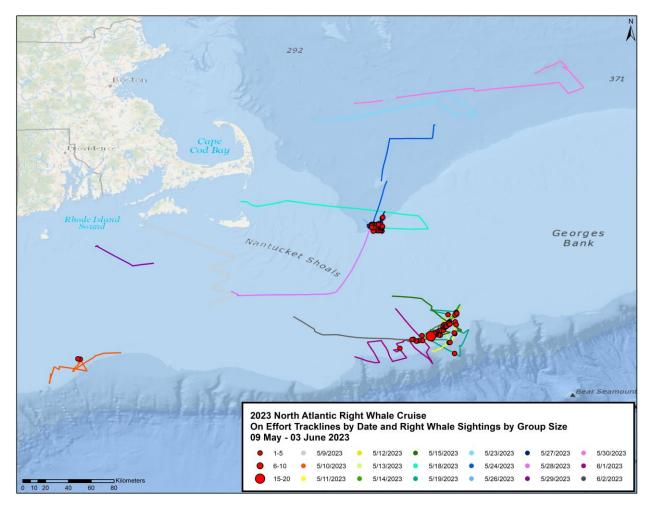
Habitat team collected 262 zooplankton samples on 24 research cruises in Cape Cod Bay

Across all platforms CCS documented at least 199 individual right whales, including:

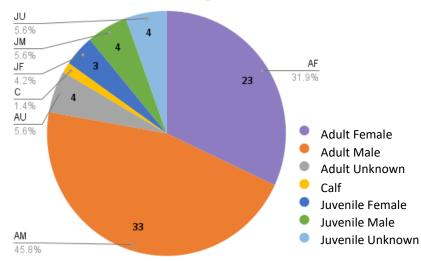
Age Class	Female	Male	Unknown Sex
Adult	55	83	5
Juvenile	13	8	23
Calf	-	-	10

RWEP team: Stormy Mayo, William Carome, Christy Hudak, Amy James, Brigid McKenna, Sasha Milsky, Ryan Schosberg, Molly Tucker

NMFS Northeast Right Whale Cruise 9 May – 3 June 2023

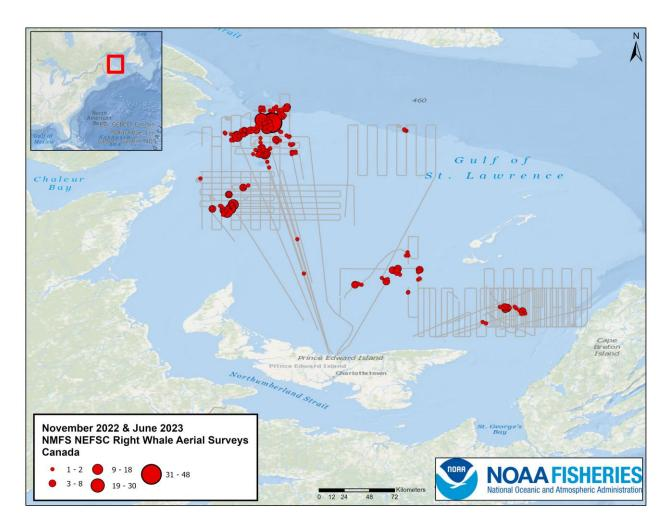


- M/V Warren Jr. surveyed from 9 May- 3 June 2023
- Sighted 73 unique right whales
- Deployed 6 digital acoustic archival tags including 1 CATs and 5 DTags
 - o Durations up to 30 hrs and average duration 9:05 hrs

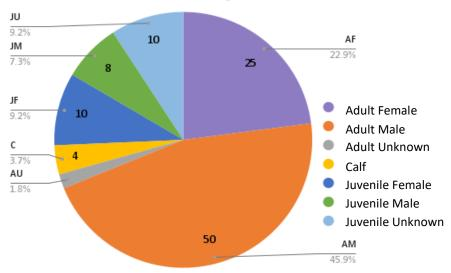


Count of Sex and Age Class

NMFS Northeast Right Whale Aerial Surveys 3-16 November 2022 & 11-22 June 2023 Canada



- NOAA Twin Otter conducted 16 surveys in Canada from 3-16 November 2022 and 11-22 June 2023
- Total flight time (including transits) was 87.6 hours
- Sighted 109 unique right whales

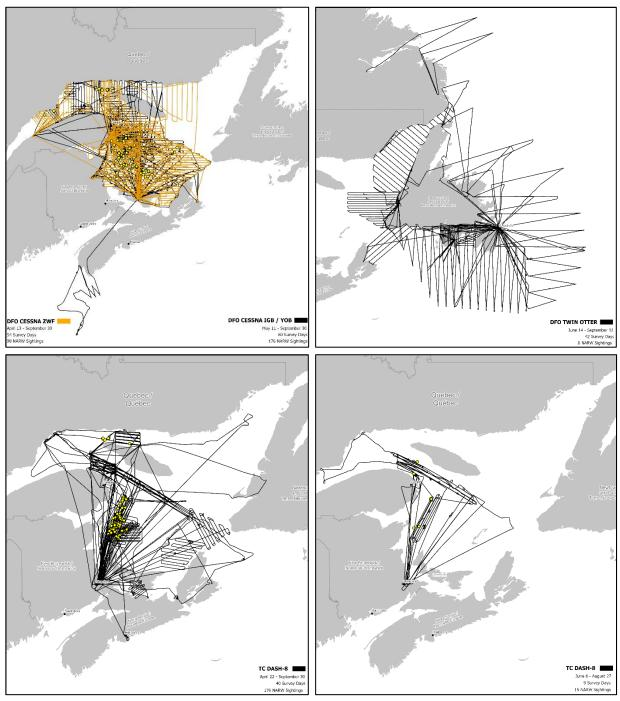


Count of Sex and Age Class





2023 Marine mammal aerial surveys in eastern Canadian waters Conducted by: DFO and TC



- Survey data collected up to and including Sept 30.
- All surveys except DFO-Twin Otter (Sept 12) extend beyond Sept 30.
- Fisheries surveillance flights conducted by DFO- Conservation and Protection not included and efforts extends beyond Sept. 30.
- Sightings in map (yellow circles) represent either single or multiple individuals.
- Imagery continues to be collected and catalogued from multiple sources (e.g., air, vessel, land) and submitted to the Right Whale Consortium

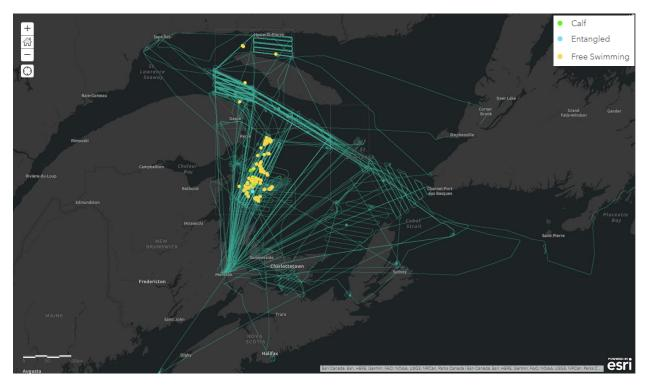
Fisheries and Oceans Canada (DFO) Science Program- Twin Otter, Cessna 1 (ZWF) and Cessna 2 (YOB **or** IGB) TC National Aerial Surveillance Program- Atlantic (Dash-8) and Central (Dash-7) TC Aircraft Services Directorate - Remotely Piloted Aircraft System (RPAS) Project







Transport Canada's National Aerial Surveillance Program (NASP) 2023 NARW Surveillance Efforts



All data in the figure above and table below are as of 2023-09-26

Month	Number of Flights	NARW Observed
April	5	0
May	8	2
June	14	71
July	12	104
Aug	8	16
Sept (up to Sept 26)	5	3



Vessel-based right whale surveys in the Gulf of St. Lawrence

Canadian Whale Institute (CWI), Anderson Cabot Center for Ocean Life at the New England Aquarium (NEAq) and Fédération régionale acadienne des pêcheurs professionnels (FRAPP)

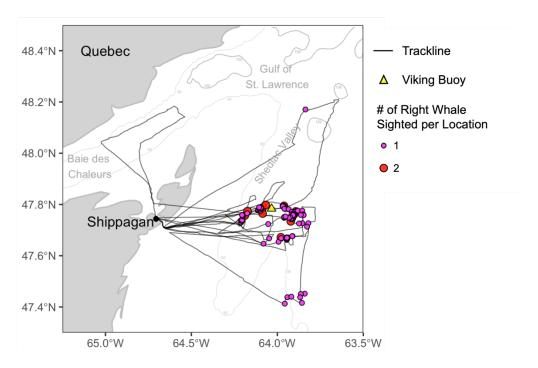


Figure 1. Vessel survey tracks shown as black lines with circles indicating locations of right whale sighting events, and colour and size reflecting number of individual whales sighted per location.

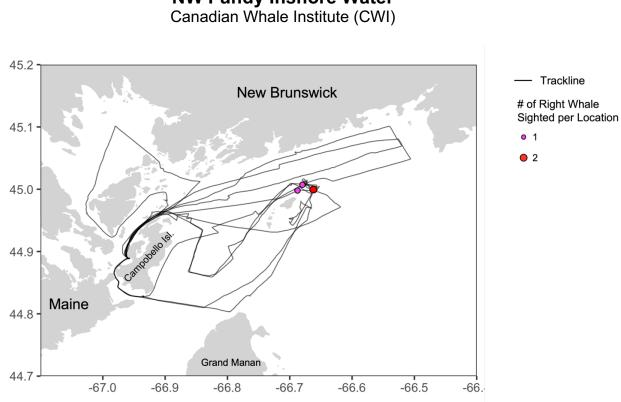
Survey period	05 - 28 July 2023
Number of survey days	13
Trackline nautical miles (NM)	765
Number of photographed whales	118
Number of unique individuals	52

Survey Team:

Canadian Whale Institute:	Moira Brown, Delphine Durette-Morin
New England Aquarium:	Kelsey Howe, Kate McPherson
FRAPP:	Stephane Ferron, Cindy Savoie, Aldo Ferron

Funding provided by: The Canada Nature Fund for Aquatic Species and Aquatic Habitat Habitat Stewardship Program for Species at Risk, Binnacle Fund via the Tides Foundation, Irving Oil, and in-kind support from FRAPP.

Research was conducted under the following license and permit/authorization issued to the Canadian Whale Institute by the Department of Fisheries and Oceans: License number 369884 under Section 52 of the Fishery Regulations; SARA permit number DFO-MAR-GLF-QUE-2023-27) under Section 73 of the Species at Risk Act; and Section 38 authorization under the Marine Mammal Regulations.



Vessel-based marine mammal surveys in the NW Fundy Inshore Water

Figure 1. Vessel survey tracks shown as black lines with circles indicating locations of right whale sighting events, and colour and size reflecting number of individual whales sighted per location.

Survey periods	27, 28, 29 Aug, 27, 28, 30 Sept
Number of survey days	6
Trackline nautical miles (NM)	340
Number of photographed whales	4
Number of unique individuals	4

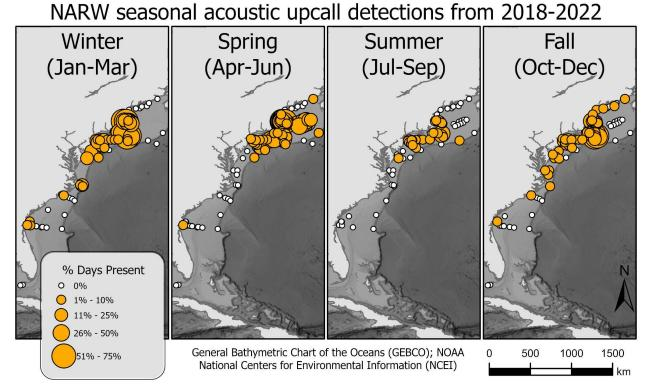
Survey Team:

Canadian Whale Institute: Delphine Durette-Morin, Moira Brown, Mackie Greene, Robert Fitzsimmons, Courtney Mortimer

Volunteers: Kelsey Howe (NEAq), Harriet Corbett (CWI), Jessica Greene (UNB)

Funding provided by: This ongoing project was supported by a financial contribution from the Coastal Environmental Baseline Program, Fisheries and Oceans Canada, Binnacle Fund, a fund of the Tides Foundation.

Research was conducted under the following license and permit/authorization issued to the Canadian Whale Institute by the Department of Fisheries and Oceans: License number 369884 under Section 52 of the Fishery Regulations; SARA permit number DFO-MAR-GLF-QUE-2023-27) under Section 73 of the Species at Risk Act; and Section 38 authorization under the Marine Mammal Regulations.



The percentage of days per season with confirmed North Atlantic right whale (NARW) upcall acoustic detections, normalized by effort and summarized for all available recordings locations (2018–2022). Filled orange circles indicate NARW acoustic presence, and circle size indicates the percentage of days with NARW acoustic detections during a season. White dots indicate recorder locations with no NARW acoustic presence for any year during that season. Data from all recorders were analyzed using varying methods by four different research groups for NARW upcalls¹⁻⁶.

These results indicate minimum right whale presence. A specific data point may contain few or no detections, this does not mean right whales were not present. Passive acoustic monitoring can only determine presence of vocally-active individuals calling within detection range of a recorder. Silent animals, or those calling beyond the range of the recorders, are not represented. For specific analyses and recording details, see NOAA's Passive Acoustic Cetacean Map (PACM).

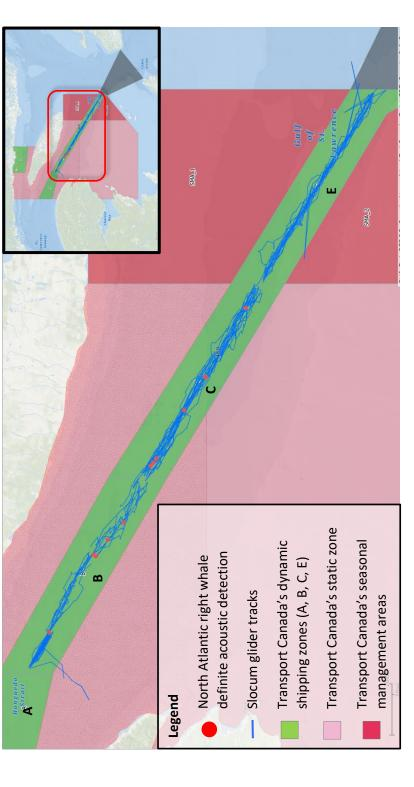
Detection data provided by: NOAA NMFS Northeast Fisheries Science Center; Cornell University- K. Lisa Yang Center for Conservation Bioacoustics; New York State Department of Environmental Conservation; Woods Hole Oceanographic Institution and partners (Wildlife Conservation Society, University of Maryland Center for Environmental Science, NAVFAC, and University of South Carolina; see <u>robots4whales.whoi.edu</u>)

¹ Baumgartner, M. F., & Mussoline, S. E. (2011). A generalized baleen whale call detection and classification system. *The Journal of the Acoustical Society of America*, *129*(5), 2889-2902. ² Davis, G. E., Baumgartner, M. F., Bonnell, J. M., Bell, J., Berchok, C., Bort Thornton, J., ... & Van Parijs, S. M. (2017). Long-term passive acoustic recordings track the changing distribution of North Atlantic right whales (Eubalaena *glacialis*) from 2004 to 2014. *Scientific reports*, *7*(1), 13460. ³ Dugan, P., Pourhomayoun, M., Shiu, Y., Paradis, R. D., Rice, A., & Clark, C. W. (2013, November). Using High Performance Computing to Explore Large Complex Bioacoustic Soundscapes: Case Study for Right Whale Acoustics. In *Complex Adaptive Systems* (pp. 156-162). ⁴ Estabrook, B. J., Tielens, J. T., Rahaman, A., Ponirakis, D. W., Clark, C. W., & Rice, A. N. (2022). Dynamic spatiotemporal acoustic occurrence of North Atlantic right whales in the offshore Rhode Island and Massachusetts Wind Energy Areas. *Endangered Species Research*, *49*, 115-133. ⁵ Gillespie, D. (2004). Detection and classification of right whale calls using an 'edge' detector operating on a smoothed spectrogram. *Canadian Acoustics*, *32*(2), 39-47. ⁶ Van Parijs, S. M., Clark, C. W., Sousa-Lima, R. S., Parks, S. E., Rankin, S., Risch, D., & Van Opzeeland, I. C. (2009). Management and research applications of real-time and archival passive acoustic sensors over varying temporal and spatial scales. *Marine Ecology Progress Series*, *395*, 21-36.



Acoustic detections of North Atlantic right whales in Transport Canada's Gulf of St. Lawrence management measure

areas: an overview of underwater Slocum glider surveillance efforts in 2023



All data in the figure above and table below are as of 2023-09-26.

Glider name	Glider name Deployment date Recovery date	Recovery date	Mission length (days)	Dynamic shipping zone (DSZ) monitored	No. of days having at least 1 definite NARW acoustic detection ¹
Peggy	April 17	Sept 22	159	DSZ E (April 19 – June 28)	4
				DSZ C (June 28 – Aug 25)	(Aug 13, 14, 16 & 17)
				DSZ B (Aug 25 – Sept 22)	
Fundy	July 26	TBD	63+	DSZ B (July 27 – Aug 24)	4 so far
			(ongoing)	DSZ C (Aug 24 – projected mid-Nov)	(Aug 13, 15 & 17, Sept 1)

¹ Upon retrieval of the gliders and full analysis of the archival data, the total number of days with at least one NARW detection may change.

Last Name	First Name	Affiliation
Abrams	Katie	Colorado State University
Adams	Jeffrey	NOAA Fisheries
Aines	Alex	Oceana
Albert	Julie	Blue World Research Institute
Alberts	Elaine	Georgia Aquarium
Albuquerque	Cristiane	Parks Canada
Allen	Dee	Marine Mammal Commission
Anderson	Johanna	Anderson Cabot Center for Ocean Life at the
Arnold	Susie	Island Institute
Asaro	Michael	NOAA Northeast Fisheries Science Center
Aschettino	Jessica	HDR
Asmutis-Silvia	Regina	Whale and Dolphin Conservation
Austin	Deborah	DFO
Azzam	Nancy	Dolphin Connection
Banning	Jackie	REGENT
Barco	Susan	RWSC
Barkaszi	Mary Jo	CSA Ocean Sciences
Barnhill	William	NOAA Fisheries, Greater Atlantic Region
Barrett	Lisa	Captain John boats
Baumgartner	Mark	Woods Hole Oceanographic Institution
Baumwell	Leah	The Pew Charitable Trusts
Beard	Kristy	NOAA Fisheries
Beaufils	Pierre	Transport Canada
Bell	Joel	Naval Facilities Engineering Systems
Bernstein	Ryan	NOAA/NMFS
Beslin	Wilfried	Fisheries and Oceans Canada
Bettridge	Shannon	NOAA Fisheries
Bieren	Stacey	DFO
Bilodeau	Maxine	Transport Canada
Bishop	Ana	Duke University
Blodgett	Ann	Calvineers
Blodgett	Story	Calvineers
Blome	Richard	Smithsonian Ocean Hall, NMNH
Blondin	Hannah	NOAA SEFSC/University of Miami
Bogomolni	Andrea	Island Foundation
Bois	Chantal	Transport Canada
Boisseau	Olly	Marine Conservation Research
Borggaard	Diane	NMFS
Bort	Jacqueline	NAVFAC Atlantic (U.S. Navy)
Bourgouin	Andeol	Université Laval
Bourque	Laura	Canadian Wildlife Health Cooperative
Brillant	Sean	Canadian Wildlife Federation
Brine	Remi	Dept of Fisheries and Oceans, Gov of CAN
Brogan	Gilbert	Oceana
Brown	Moira	Canadian Whale Institute
Browne	David	Canadian Wildlife Federation

Last Name	First Name	Affiliation
Brusa	Jamie	Integrated Statistics/NEFSC
Burgess	Liz	Anderson Cabot Center for Ocean Life at the
Burke	Erin	MA DMF
Calouro	Moses	Maritime Information Systems, Inc.
Cameron	Sarah	Oceana Canada
Cammen	Kristina	University of Maine
Campion	Kevin	Save the North Pacific Right Whale
Capotosto	David	Ropeless Systems, Inc.
Carduner	Jordan	Equinor
Carlyle	Cody	University of New Brunswick - Saint John
Caron	Lori	IFAW
Carroll	Alexandra	Naval Undersea Warfare Center
Casoni	Beth	Massachusetts Lobstermen's Association
Casoni	Dave	Massachusetts Lobstermen's Association
Chadwick	Katharyn	Saint Mary's University
Cho	Michelle	Anderson Cabot Center for Ocean Life at the
Cholewiak	Danielle	NOAA Fisheries/NEFSC
Chosid	David	MA Div of Marine Fisheries
Chou	Emily	NOAA Fisheries
Clark	Marie-Eve	Merinov
Cohen	Joel	Blue World Research Institute
Cole	Alexandra	Canadian Wildlife Federation
Cole	Tim	NOAA/NEFSC
Coleman	Taylor	Duke University
Collins	Kathleen	International Fund for Animal Welfare
Compton	Karen	DFO
Conger	Lisa	NOAA/NEFSC
Coogan	Colleen	NMFS
Cook-Ohryn	Candice	Shell Energy
Cornish	Victoria	Marine Mammal Commission
Cross	Cheryl	NOAA
Crossman	Carla	Saint Mary's University
Crowe	Leah	NEFSC/U of Otago
Crum	Nathan	Florida FWC
Cukierski	Luke	Calvineers
Dahl	Soren	NOAA Fisheries
Damon-Randall	Kimberly	NOAA/NMFS/OPR
Davenport	Jane	Defenders of Wildlife
Daves	Nancy K	Tybee Island Marine Science Center
Davies	Kimberley	University of New Brunswick
Davis	Genevieve	Northeast Fisheries Science Center
Dean	Nick	Spindrift Images
DeAngelis	Monica	Naval Undersea Warfare Center
Delaney	John	Downeast Charter Boat Tours
deLesdernier	Suzanne	Retired School Teacher/Activist
Demaisy	Delphine	College of the Atlantic

Last Name	First Name	Affiliation
Deuel	Katharine	The Pew Charitable Trusts
Dewland	Jennifer	PEI Fishermans Association
Di-Lernia	Megan	NOAA
Dillon	Danielle	Anderson Cabot Center for Ocean Life at the
DiMarzio	Nancy	Naval Undersea Warfare Center
DiMonti	Anne	Audubon Society of Rhode Island
Dion	Danielle	Quoddy Link Marine
Dobbin	Lindsay Dawn	Lindsay Dawn Dobbin
Dodd	Mark	GANDR
Doehring	Chris	Ai2/EarthRanger
Dolan	Karin	Naval Undersea Warfare Center
Donahue	Briony	Maine Department of Marine Resources
Drake	Hannah	Canadian Wildlife Federation
Drewitt	Lysiane	Transports Canada Sécurité maritime
Dufour	Mylene	
Durazo	Paulette	Center for Coastal Studies
Durette-Morin	Delphine	Canadian Whale Institute
Edmonds	Melissa	Southern Environmental Law Center
Ellis	Sara	Marineland Right Whale Project
Elmslie	Kim	Oceana Canada
Engelhaupt	Amy	Amy Engelhaupt Consulting
Engelhaupt	Dan	HDR
Engleby	Laura	NOAA Fisheries Service SERO
Esch	Carter	NOAA/NMFS Office of Protected
Evans	Taylor	Stony Brook University SoMAS
Fasick	Jeffry	University of Tampa
Fauquier	Deborah	National Marine Fisheries Service
Ferreira	Andréa	UNB
Ferron	Stephane	Équipe de désempêtrement du Golfe
Fink	Sheryl	IFAW
Fiotakis	John	Fiomarine Pty Ltd
Fitzsimmons	Robert	Campobello Whale Rescue Team
Flammang	Brooke	NJIT
Foley	Heather	NOAA Fisheries NEFSC
Fortin	Emily	College of the Atlantic
Fortune	Sarah	Dalhousie University
Foster-Taylor	Kellie	NOAA/NMFS/IATC
Foxall	Damian	11th Hour Racing team
Franco	Crystal	NOAA Fisheries
Frasier	Brenna	Nova Scotia Museum
Frasier	Timothy	Saint Mary's University
Frazao	Fabio	Dalhousie University
Friedman	Alexandra	Dalhousie University
Frith	Rhyl	Dalhousie University
Fuchs	Jaclyn	NOAA NMFS
Fuller	Erica	Conservation Law Foundation

Last Name	First Name	Affiliation
Gahm	Meghan	NMFS Office of Protected Resources
Gallien	Jean-Rene	Agriculture, Aquaculture & Fisheries, NB
Ganley	Laura	Anderson Cabot Center for Ocean Life at the
Garrison	Lance	NOAA/ NMFS
Gaston	Caleb	Dominion Energy
Gatzke	Jennifer	NOAA NMFS WCR
George	Clay	NOAA Fisheries Service
Gerrior	Pat	NOAA Fisheries retired
Gillett	Roxanne	Fisheries and Oceans Canada
Gilpin	Henry	College of the Atlantic
Giugni	Laurent	Canadian Space Agency
Goebel	Jennifer	NMFS GARFO
Goldstein	Howard	NOAA National Marine Fisheries Service
Good	Caroline	NMFS, Office of Protected Resources
Gopeechund	Vandana	Transport Canada
Goulet	Pete	Fisheries and Oceans Canada
Greene	Mackie	Campobello Whale Rescue Team
Grewal	Corie	Integrated Statistics, Inc.
Griffin	Mackenzie	NOĀA
Grundy	Benjamin	Center for Biological Diversity
Guenther	Carla	Maine Center for Coastal Fisheries
Gulland	Frances	Marine Mammal Commission
Hache	Robert	STF Consulting Inc.
Hager	Mark	New England Marine Monitoring
Hager	Rachel	NOAA
Hain	Jim	Associated Scientists at Woods Hole
Halpin	Patricia	University of New Hampshire
Hamilton	Philip	Anderson Cabot Center for Ocean Life at the
Hapeman	Amy	NOAA National Marine Fisheries Service
Harrison	Rachel	Ashored
Hart	Randle	Saint Mary's University
Hayden	Kelsey	Fisheries and Oceans Canada
Hayes	Sean	NMFS
Heaslip	Susan	Fisheries and Oceans Canada
Hébert	Marcel	Association des Crabiers Acadiens ACA
Heinemann	Dennis	Marine Mammal Commission
Henninger	Heidi	NOAA Contractor
Henry	Allison	NOAA/NEFSC
Higgins	Jean	NOAA Fisheries GARFO
Hintz	Megan	Washington Dept. Fish and Wildlife
Hostetter	Patrice	Florida Fish and Wildlife
Hotopp	Alice	University of Maine
Houstin	Aymeric	Woods Hole Oceanographic Institution
Howes	Laura	Boston Harbor City Cruises/UMass Boston
Hruby	Kate	Save the North Pacific Right Whale
Hsu	Sharon	Anderson Cabot Center for Ocean Life at the

Last Name	First Name	Affiliation
Huamani	Alessandra	Integrated Statistics/ NOAA
Hubard	Carrie	NOAA Fisheries
Hudak	Christy	Center for Coastal Studies
Hulburt	Clara	Teledyne Marine
Huntington	Julie	Whale Release and Strandings,
Hynes	Natasha	University of New Brunswick
Indeck	Katherine	University of New Brunswick
Innis	Charlie	Anderson Cabot Center for Ocean Life at the
Isnor	Holly	Ecology Action centre
Ivens-Duran	Morgan	CA Department Fish and Wildlife
Jackson	Katie	Florida FWC
Jakush	Jen	Florida FWC
James	Amy	Center for Coastal Studies
Jarvis	Susan	Naval Undersea Warfare Center
Javdan	Shiva	Canadian Wildlife Federation
Jeans	Meghan	Binnacle Fund
Johnson	Catherine	Fisheries and Oceans Canada
Johnson	Hansen	Anderson Cabot Center for Ocean Life at the
Johnson	Kirklen	Canadian Wildlife Federation
Jones	Lindsey	Allied Whale, College of the Atlantic
Jubinville	Isabelle	Oceana Canada
Kang	Bokgyeong	Duke University
Kean	Jackie	Fisheries & Oceans Canada
Keane	Ellen	NOAA Fisheries
Keller	Elizabeth	NOAA / NMFS
Kelly	Jennifer	Whale and Dolphin Conservation
Kennedy	Malcolm	Whale Seeker
Kenney	Adam	Fish Harvester - LFA 34
Kenney	Robert	URI Graduate School of Oceanography
Kerr	Darcy	College of the Atlantic
Kershaw	Francine	NRDC
Khan	Christin	NOAA Fisheries
Kindley	Emma	FWC
Kirkham	Jay	Dalhousie University
Kirkpatrick	Cara	Genome Atlantic
Kiseliova	Olga	Fisheries and Oceans Canada
Kneisel	Annabelle	Calvineers
Knowlton	Amy	Anderson Cabot Center for Ocean Life at the
Kohut	Josh	Rutgers University
Koilpillai	Hana	NOAA
Kolkmeyer	Trip	GADNR
Koopman	Heather	GMWSRS/UNCW
Kraus	Scott	NEAq Emeritus
Kreuser	Abigail	University of South Carolina
L. Couture	Émilie	CHWC/ Université de Montréal
Labbe	Adele	DFO

Last Name	First Name	Affiliation
LaBrecque	Erin	Marine Mammal Commission
Lacaille	Elise	Transport Canada
LaCroix	Marianne	Maine Lobster Marketing Collaborative
Lacroix-Lepage		DFO
Lameyer	Tracy	Calvineers
Lamontanaro	Luke	Calvineers
Landry	Melissa	Fisheries and Oceans Canada
Landry	Scott	Center for Coastal Studies
Lang	Jon	
Lanteigne	Jean	FRAPP
Laspada	Christian	Regional Wildlife Science Collaborative
Leach	Lauri	Marine Mammal Commission
Lebow	Kathryn	US Army Corps of Engineers
Lecavalier	Laurence	Transport Canada
Lesage	Véronique	Fisheries and Oceans Canada
Lessard	Josée	Transports Canada
Levenson	Jacob	BOEM
Lewandowski	Naomi	DOE Wind Energy Technologies Office
Lilly	Laura	Boston Harbor City Cruises
Linden	Daniel	NOAA Fisheries
Lisi	Niki	NMFS OPR
Lockwood	David	Anderson Cabot Center for Ocean Life at the
Lonati	Gina	University of New Brunswick Saint John
Long	Kristy	NMFS Office of Protected Resources
Lucas	Charles	Broad Reach Fund
Lynch	Bob	Center for Coastal Studies
Lynch	Patrick	NOAA Fisheries
Lysiak	Nadine	New England Aquarium
Mahoney	Ryan	Clearwater Seafoods, Fleet Office
Mahoney	Kara	Anderson Cabot Center for Ocean Life at the
Malagon	Sam	NavFeas - Data & Logistics Software
Malek	Jenna	NOAA Fisheries, Alaska Region
Mancuso	Carl	Teledyne Marine - Benthos
Mandelman	John	Anderson Cabot Center for Ocean Life at the
Manley	Steve	NOAA/OPR/MMHSRP
Marrone	Daniel	NOAA
Marsjanik	Elizabeth	Vineyard Offshore
Martin	Bryan	Maritime Aboriginal Peoples Council
Martin	Morgan	Bureau of Ocean Energy Management
Martin	Rob	NOAA
Mathews	Jessie	Maine Department of Marine Resources
Mawer	Kalen	Eastern Charlotte Waterways Inc.
Mayette	Alexandra	Canadian Wildlife Federation
Mayo	Stormy	Center for Coastal Studies
McCarron	Patrice	Maine Lobstermen's Association
McClenahan	Shasta	NOAA/NMFS/OPR

Last Name	First Name	Affiliation
McCormack	Sarah	Whale and Dolphin Conservation
McDormand	Pamela	University of Edinburgh
McKenna	Brigid	Integrated Statistics/NEFSC
McKenna	Katherine	Anderson Cabot Center for Ocean Life at the
Mckercher	Katherine	Fisheries and Oceans Canada
McLanaghan	Richard	Marine Conservation Research
McPherson	Kate	Anderson Cabot Center for Ocean Life at the
McWeeny	Bill	The Calvin Project
Mechling	Jesse	Center for Coastal Studies
Melone	Thomas	Allco Renewable Energy Limited
Merriman	Cathy	Fisheries and Oceans Canada (DFO)
Messina	Marianne	Artsmash RI
Meyer	Chloe	College of the Atlantic
Meyer-Gutbrod	Erin	University of South Carolina
Millan Ambert	Ashley	Center for Coastal Studies
Millar Lapointe	Genevieve	C&P - DFO
Miller	Alicia	NOAA Fisheries
Miller	Carolyn	Woods Hole Oceanographic Institution
Miller	Christina	Author
Moise	Meredith	NMFS GARFO
Moloney	John	JASCO Applied Sciences
Moon	Mark	Calvineers
Moore	Michael	Woods Hole Oceanographic Inst.
Moors-Murphy	Hilary	Fisheries and Oceans Canada
Morden	Andrea	Dept of Fisheries and Oceans, Gov of CAN
Morgan	Alexia	Sustainable Fisheries Partnership
Morin	David	NOAA Fisheries
Morissette	Katherine	Gulf Of St.Lawrence Allied Fisheries
Morissette	Lyne	M - Expertise Marine
Morris	Lorraine	Maine Department of Marine Resources
Morrison	Kara	Maine Lobster Marketing Collaborative
Morse	Laura	Invenergy
Moscrop	Anna	Marine Conservation Research
Mortimer		Canadian Whale Institute
Mrazek	Courtney Kirsti	Eastern Charlotte Waterways Inc.
Murray	Anita	Maine Department of Marine Resources
Nazzaro	Laura	Rutgers University
Neyman	Lisa	Florida FWC
Noel	Martin	APPCA
Nolet	Veronique	Transport Canada
Norman Norman	Kathleen	
Norris	Jae	College of the Atlantic
Nuzzi	Rebecca	Maine Lobstermen's Association
O'Brien	Orla	Anderson Cabot Center for Ocean Life at the
O'Connell	Kate	Animal Welfare Institute
O'Connor	Meghan	Florida FWC

Last Name	First Name	Affiliation
Ogilvie	Alison	Integrated Statistics/ NEFSC
O'Regan	Emily	Tufts University
Orphanides	Chris	NOAA Fisheries
Orton	Richard	Saint Mary's University
Ouellet	Pier-Luc	C&P - DFO
Palmer	Danielle	NOAA NMFS
Palombo	Marc	Northeast Fisheries Science Center
Parks	Susan	Syracuse University
Patterson	Susan	Naval Undersea Warfare Center
Paulin	Annie	GNB
Peck	Genevieve	Memorial University of Newfoundland
Pegg	Nicole	FAU HBOI
Pellerin	Mathieu	Pêches et Océans Canada
Pendleton	Daniel	
Pepper	Britney	Duke University
Perry	Andrea	Broad Reach Fund
Pettis	Heather	Anderson Cabot Center for Ocean Life at the
Phillips	Kimberly	Saint Mary's University
Pirotta	Enrico	University of St Andrews
Pitchford	Thomas	Florida Fish & Wildlife Commission
Powell	Kristen	WWF-Canada
Powelson	Abram	College of the Atlantic
Prat	Jasmine	NOAA/NMFS/IATC
Rabon	Alexis	Rudee Tours
Radvan	Sonya	Saint Mary's University
Ramasamy	Jeevanandan	NJ Wind Institute
Ramp	Christian	Fisheries and Oceans Canada
Rand	Kevin	SMELTS.org
Ratelle	Stephanie	DFO
Rath	Jonah	College of the Atlantic
Read	Andrew	Marine Mammal Commission
Redding	Gray	National Fish and Wildlife Foundation
Redfern	Jessica	Anderson Cabot Center for Ocean Life at the
Reeb	Desray	BOEM
Reiser	Craig	Smultea Sciences
Reiter	Sarah	Anderson Cabot Center for Ocean Life at the
Rice	Jake	FFAW
Rickard	Meghan	NYS Dept. of Environmental Conservation
Riels	Richard	SMELTS.org
Roberts	Jason	Duke Marine Geospatial Ecology Lab
Robichaud	Paul	APPCA
Rolland	Rosalind	New England Aquarium
Romano	Tracy	Mystic Aquarium
Ross	Camille	Bigelow Laboratory/UMaine
Rossiter	William	NY4WHALES
Rowles	Teresa	NOAA OPR

Last Name	First Name	Affiliation
Ruge	Shaun	Garmin
Salinger	Audrey	Saint Mary's University
Sanchez	Mili	Fisheries and Oceans Canada
Sanders	Emma	Saint Mary's University
Saulnier	France	Department of Fisheries and Oceans (DFO)
Schick	Robert	Duke University
Schnell	Marina	College of the Atlantic
Schosberg	Ryan	Center for Coastal Studies
Schuler	Alicia	NOAA Fisheries
Schulte	Dianna	Blue Ocean Society for Marine Conservati
Schuman	Jeannie	Calvineers
Sefah-	Amadi Afua	University of South Carolina
Seton	Rosemary	Allied Whale, College of the Atlantic
Sharp	Sarah	IFAW
Shervanick	Kara	NOAA Fisheries Service SERO
Siemann	Liese	Coonamessett Farm Foundation
Silva	Kirsten	UMCES Chesapeake Biological Laboratory
Silva	Tammy	NOAA Stellwagen Bank NMS
Simmons	Acadia	Calvineers
Simmons	Aurora	Calvineers
Simmons	Jake	Calvineers
Singer	Julia	Oceana
Sisson	Nick	NOAA Fisheries - GARFO
Skripsky	Sahra	Canadian Wildlife Federation
Sloan	Amy	NOAA Fisheries
Smith	Ainsley	NOAA Fisheries
Smith	Dan	WHOI/NOAA (contractor)
Snyder	Pam	New England Aquarium
Solinger	Laura	NOAA NEFSC
Sorochan	Kevin	Fisheries and Oceans Canada
Sowder	Brenna	Maine Coalition for NARW
Spradlin	Trevor	NOAA
Sprague Jr	Phineas	Portland Yacht Services
Springate	Leah	Saint Mary's University
Sprinkel	Valerie	Theater of the Sea
Stadler	Lindsey	NMFS - OPR
Stamieszkin	Karen	Bigelow Laboratory for Ocean Sciences
Staples	Kevin	Maine Department of Marine Resources
Stein	Peter	Scientific Solutions, Inc.
Stepanuk	Julia	Biodiversity Research Institute
Stephenson	Toby	College of the Atlantic
Stokes	Ashley	Seacoast Science Center
St-Pierre	Anne P.	Fisheries and Oceans Canada
Summers	Erin	Maine Department of Marine Resources
Swartz	Aronah	College of the Atlantic
Taylor	Jessica	OPR/National Marine Fisheries Service

Last Name	First Name	Affiliation
Taylor	Nikki	JNCC
Testa	Jamie	UMCES Chesapeake Biological Laboratory
Theriault	Isabelle	DFO
Thiery	Fanny	Université Laval
Thomas	Peter	Marine Mammal Commission
Thomas	Richard	Tracta Engineering Inc.
Thompson	Elizabeth	DFO
Tilas	Kim	Mass Env Trust
Tobey	Will	Calvineers
Todd	Sean	College of the Atlantic
Townsend	Kathryn	Maritime Aboriginal Peoples Council
Transue	Lindsey	NOAA NEFSC
Trego	Marisa	NOAA Fisheries, WCR
Tritt	Howard	NMFS, PRD
Tucker	Molly	Center for Coastal Studies
Unal	Ebru	Mystic Aquarium
Urbancic	Krystyna	Canadian Wildlife Federation
Vance	Shelby	Anderson Cabot Center for Ocean Life at the
Vanderlaan	Angelia	Fisheries and Oceans Canada
Vatcher	Hanna	Canadian Wildlife Federation
Veenstra	Kaitlyn	Canadian Wildlife Federation
Velandia	Nicole	Maine Department of Marine Resources
Verge	Darrin	ROMOR Ocean Solutions
Vézina	Elizabeth	Canadian Wildlife Federation
Vonberg	Hannah	Saint Mary's University
Walia	Matthew	NOAA Office of Law Enforcement
Walker	Robyn	Fisheries and Oceans Canada
Walla	Brigitte	Smith College
Wang	Steve	Swarthmore College
Ward	Leslie	FL Fish&Wildlife Conservation
Warren	Amy	Anderson Cabot Center for Ocean Life at the
Warren	Joseph	Stony Brook University
Was	Lucille	Calvineers
Webster	Anne	Hatfield Consultants
Webster	Corey	Conservation & Protection
Weinrich	Mason	CCS/WC of NE
Weise	Michael	ONR
Weiss	Sarah	Office of Naval Research
Welsh	Haley	Dept of Fisheries and Oceans, Gov of CAN
White	Melanie	Clearwater Marine Aquarium Research Inst
Whitesell	Sharon	Orsted
Wilder	Julianne	NOAA NEFSC
Wilding	Sam	Monterey Bay Aquarium
Wilkin	Sarah	NOAA Fisheries OPR
Wilkins	Sarah	New England Aquarium
Willey	Thom	Calvineers

Last Name	First Name	Affiliation
Willse	Nathaniel	State University of New York Stony Brook
Wimmer	Tonya	Marine Animal Response Society
Wood	Cathryn	Maine Department of Marine Resources
Wray	Russell	MCNARW
Wright	Andrew	George Mason University
Yack	Tina	Duke
Yasue	Mai	University of British Columbia
Zani	Monica	Anderson Cabot Center for Ocean Life at the
Zerbini	Alexandre	CICOES/University of Washington &
Kamen	Paul	Surface Propulsion Analysis
Ollier	Angelique	Independent
Robinson	Caleb	Microsoft AI for Good Research Lab
McLellan	Bill	University of North Carolina, Wilmington
Murphy	Megan	DFO